







# 2009 Development Priorities Plan

**March 2009** 

### **Table of Contents**

1	INTRODUCTION	1
2	CRITERIA FOR DETERMINING THE PRIORITY OF SUBDIVISIONS	3
3	EXPLANATION OF SCHEDULES IN THE DPP	5
4	EXPLANATION OF COLUMNS AND HEADINGS IN SCHEDULE 4	14
5	FLEXIBILITY	16
6	SUMMARY OF DEVELOPMENT ACTIVITY IN 2008	17
7	FORECAST OF SUBDIVISION AND PERMIT ACTIVITY FOR 2009	20
8	GROWTH MANAGEMENT AND THE FUTURE OF THE DPP	22
9	CIRCULATION OF DRAFT DPP TO THE DEVELOPMENT INDUSTRY	26
10		
1	10.1 Registration Activity	27
1	10.2 Building Permit Activity	27
1	10.3 Phasing Policy	28
1	10.4 Water and Wastewater	29
1	10.5 Recommendations	29

#### **Schedules**

- 1 Number, type and Distribution of Potential units in Draft Plans of Subdivision registered between October 31, 2007 and October 31, 2008.
- 2 Summary of 2009 Post 2010 Proposed Registration
- 3 Draft Plan Approval Activity (includes Plans that were Draft Approved in 2008 and Plans anticipated to be considered for Draft Plan Approval in 2009)
- 4 Summary, Draft Approved and Preliminary Plans (Northeast, Northwest and South including map)
- 5 Building Permits for new Residential Units by Dwelling Unit Types as of October 31, 2008.
- 6 Residential Construction Activity by Unit Type, City of Guelph 1987 to 2008.
- 7 Table 1: Potential Development Summary Short, Medium and Long Term, October 31, 2008.
  - Table 2: Building Permits and Vacant Lots by Registered Plan of Subdivision
  - Map 1: Remaining Units by Registered Plan of Subdivision
  - Map 2: Infill Townhouse and Apartment Sites
- 8 3<sup>rd</sup> Quarter Updates on Wastewater Treatment Plant Flows and Water Treatment Flows
- 9 Total Draft and Registered Plan Analysis
- 10 Written Responses to the Draft DPP
- 11 Staff Response

#### 1 INTRODUCTION

The Development Priorities Plan (DPP) is prepared annually by Community Design and Development Services with the assistance of the Finance Department. The first annual DPP was prepared in 2001 as a recommendation from a study of the Development Services function of the City undertaken by Arthur Anderson in 1999.

The DPP is intended to manage the rate and timing of development in the City. The DPP provides a multi-year forecast of development activity as measured by the anticipated registration of draft plans of subdivision. The DPP has evolved over time and is now also used to track available residential infill opportunities and the number of potential new units created by zone changes and condominiums outside of plans of subdivision. The preparation and approval of the DPP is in keeping with one of the goals of the 'City of Guelph Strategic Plan 07 and beyond – The city that makes a difference' being "An attractive, well-functioning and sustainable city". Through the recommendations in the DPP, City Council establishes priorities for the planning and development of future growth areas.

Other objectives of the Plan, as amended in July 2007, include:

- 1. To manage the rate and timing of development in the City through a multi-year forecast of development activity as measured by the anticipated registration of draft plans of subdivision.
- 2. To outline the municipal intentions with respect to the review, processing and servicing of plans of subdivision (residential and industrial).
- 3. To provide a tool to assist with integrating the financial planning of growth related capital costs (10-Year Capital Budget Forecast) with land use planning and the timing of development in new growth areas.
- 4. To address how growth will proceed over the long term in conjunction with the long term fiscal growth model and to maintain control over the City's exposure to the underlying costs of growth.

Notes:		

2009 DPP Page 1 of 30

- 5. To ensure an adequate supply and mix of housing units consistent with the goals and objectives of the Official Plan and to ensure a minimum three year supply of residential units in draft approved and registered plans to satisfy the housing policies of the Provincial Policy Statement.
- 6. To monitor the rate and timing of growth in keeping with Places to Grow densities for the Greenfield area and in meeting the intensification target.
- 7. To ensure that the proposed rate and timing of growth is consistent with current Council endorsed population projections.
- 8. To assist the development industry and Boards and agencies involved in development (School Boards, Guelph Hydro) by providing growth and staging information for the City.

The DPP provides information to the development industry, individual landowners and the general public about the priorities for current and future residential and industrial development.

The DPP is also prepared in accordance with the policies of the City of Guelph Official Plan, in particular Section 4.2.3, which states:

"The City will undertake a strategic review of its growth management objectives and policies. As an interim step, a development priorities plan will be prepared that will assist in defining the rate, timing and location of development and redevelopment that should occur in the Municipality. This plan prepared and updated on an annual basis, will provide a multi-year forecast of growth."

By approving the 2009 DPP, City Council will set a limit for the creation of potential dwelling units from Registered Plans from October 31, 2008 to October 31, 2009 (see **Schedule 2**). Staff will manage the registration of the various subdivisions identified for 2009 in keeping with the approved dwelling unit target. Further, Council will also identify those Draft Plans of Subdivision (or phases) that are anticipated to be considered for Draft Plan Approval (DPA) in 2009 (see **Schedule 3**). Staff will allocate time and resources to resolving issues associated with these draft plans so that they may be considered for DPA by Council in 2009.

City Council sets a limit on the creation of potential dwelling units through the approval of the annual DPP.

2009 DPP Page 2 of 30

The sections that follow explain the criteria used by Staff for determining the priority of subdivisions and provide an explanation for the DPP schedules. This document also outlines the flexibility clause and the process to advance the registration of a subdivision (or a particular phase) into the current year.

#### 2 CRITERIA FOR DETERMINING THE PRIORITY OF SUBDIVISIONS

The DPP annually approves the subdivisions (or phases), already Draft Approved, that may be registered. The plan also identifies the preliminary plans of subdivision that staff intend to present to City Council for consideration of Draft Plan Approval in the short term. A number of factors have been considered in determining the priority for Registration and Draft Plan approval.

The factors influencing the support for a Registration include:

- Location of plan within the 'Built Boundary' or 'Greenfield' areas of the City as per the Growth Plan for the Greater Golden Horseshoe;
- Any required Capital works have been approved in the 10 year Capital Forecast;
- Appropriate Phasing Conditions have been fulfilled (e.g. approval of an EA);
- Proximity of servicing (e.g. end of pipe versus need for a service extension);
- Servicing capacity (water and waste water);
- The realization of the goals, objectives and policies of the Official Plan (e.g. design, layout etc.);
- The objective of balanced community growth in all three geographic areas (NW, NE and South);

		_
		_
		_
		-
		-
 		_
		-
		_
		_
		-
		-
		_
		_
 	 	_
		-

2009 DPP Page 3 of 30

- The provision of Community benefits (e.g. the addition of parks and school sites);
- Commitment by the Developer (e.g. signing of Engineering Services agreement, posting of Letters of Credit);
- Status and complexity of Draft Plan conditions and timing to fulfill (e.g. need for Environment Implementation Report);
- The variety and mix of housing units being provided;
- Consideration of the City's Growth Management objectives (an average annual growth rate of 1.5 %) and Population Projections; and
- Review of Staff resources.

The factors influencing the consideration of Draft Plan approval are:

- Conformity of the plan to the density targets of the Growth Plan for the Greater Golden Horseshoe;
- The status of relevant Community, Secondary Plans or Watershed Studies;
- Conformity with the Official Plan and any applicable Secondary or Community Plan;
- Community Energy Plan considerations;
- The need for growth to maintain a minimum 3-year supply of dwelling units in Draft Approved and Registered Plans;
- The need and status of required Capital works in the 10 year Capital Forecast;
- Servicing capacity (water and waste water);
- Council's approved "Phasing Policy for New Large-Scale Residential Plans of Subdivision";

Notes:		
		-
		_
		_
		_
		-
		-
		_
		_
		-
		_
		_
		-
		_
		_
		-
		_
		_
		-

2009 DPP Page 4 of 30

- The objective of balanced community growth in all three geographic areas (Northwest, Northeast and South).
- Complexity of issues and the time necessary to resolve them (e.g. environmental impact, neighbourhood concerns); and
- Review of Staff resources.

#### 3 EXPLANATION OF SCHEDULES IN THE DPP

The Development Priorities Plan Report 2009 – Post 2010 is comprised of several schedules with development activity statistics for the City of Guelph. In most cases the tables are divided into three geographical areas of the City, "Northwest", "Northeast" and "South", that correspond with the geographical areas that were used for the Population Projections Report ("City of Guelph Household and Population Projections 2001-2027). In 2008, new population projections have been approved as part of the Growth Management Strategy which project a population of 175,000 in 2031 and a 1.5% growth rate til 2031. The Growth Management Strategy projects approximately 1000 new dwelling units per year until 2011, then approximately 1100 new units per year til 2031.

The Schedules are described in detail below:

Schedule 1: Development Activity between October 31, 2007 and October 31, 2008.

This Schedule now contains four parts. Part A reports on subdivisions that were registered in the period October 31, 2007 to October 31, 2008. Part B is new for the 2009 DPP and shows approved zone changes and condominiums outside of plans of subdivions that are greater than 10 units in size. Both of these tables now identify whether developments were in the Built Boundary or Greenfield area.

Based on population projections, Guelph is expected to grow at an annual rate of approximately 1000 - 1100 dwelling units per year for the period 2006-2031.

2009 DPP Page 5 of 30

Part C of **Schedule 1** also compares the potential dwelling unit totals against the approved DPP registration target for the same time period (in this case the 2008 DPP). Part D is a graphical comparison of the figures in Part C. When a plan of subdivision is registered, the number of potential dwelling units created by the registration of the plan is added to the short-term supply of dwelling units (see **Schedule 7**).

Registration activity will not exceed the approved DPP dwelling unit target unless authorized by Guelph City Council.

The plans that were registered between October 31, 2007 and October 31, 2008 are divided into three geographic areas of the City. The unit counts are potential dwelling units and are not indicative of building permit activity (this information is provided on **Schedule 5**). The table shows the number of dwelling units that could be created if the registered plans were fully built out in accordance with the maximum number of dwelling units permitted in the approved zoning.

Through Council's approval of the 2008 DPP, 1059 potential units could have been registered in 2008. Schedule 1 shows that 5 plans of subdivision (or phases) achieved registration in 2008 or executed a subdivision agreement. These plans provide a total of 689 potential dwelling units; 25% of the units are detached and 75% are multi-residential units. In total, 79% of the registration activity occurred in the South and 21% in the Northeast area of the City. On average, 960 units have been registered each year since the inception of the DPP in 2001.

#### Schedule 2: Summary of 2009 – Post 2010 Proposed Staging, Dwelling Unit Targets.

This Schedule summarizes the staging of development for plans of subdivision for the years 2009, 2010 and post 2010. This schedule also provides a breakdown of all of the dwelling units that could result from Draft Approved and Preliminary Plans of Subdivision as of October 31, 2008.

Schedule 2 of the DPP displays the recommended number of dwelling units in plans of subdivision to be approved for registration in 2009.

2009 DPP Page 6 of 30

The portion of the table entitled "2009 Proposed Registrations" is the recommended dwelling unit limit that City Staff are recommending City Council to approve for the year 2009. The recommendation for the 2009 DPP is a total of 1160 potential units in 10 plans of subdivision; two plans do not contain any residential units (23T-03507 Pergola commercial and 23T-03501 Hanlon Creek Business Park). In total 272 of the potential units would be registered within the Built Boundary and 888 units would be in Greenfield areas.

The portion of the table entitled "2010 Anticipated Registrations" is a summary of the likely registration activity in the year 2010, based on input received from the Development Community and staff's assessment of the criteria for determining the priority for subdivision registration. This portion of the table is not a commitment for registration during 2010 because the DPP is approved on an annual basis and provides a Council commitment for the next year only (in this case 2009). It is however, staff's best estimate of the plans that could be registered during 2010. **Schedule 2** shows that currently 680 potential units are anticipated to be registered in 2010.

The final portion of the table entitled "Post 2010 Anticipated Registrations" summarizes the potential dwelling units within all remaining plans for subdivision that have received Draft Plan approval or have been submitted on a preliminary basis to the City. There are approximately 3922 potential units in proposed plans of subdivision that are projected to be registered post 2010.

#### Schedule 3: Draft Plan Approval Activity

This schedule provides information on current and future Draft Plan approval (DPA) activity in the City. The table entitled "Plans Anticipated to be considered for Draft Plan Approval in 2009" highlights the draft plans (or phases) that staff expect will be ready to be considered by Council during 2009. Inclusion in this table does not guarantee that the plan will be presented to Council for consideration of DPA in 2009 nor does it commit Council to approving all, or any portion, of the plan. Staff will however allocate time and resources to evaluating the application and resolving issues associated with

Schedule 3 displays the plans that are anticipated to be considered for Draft Plan approval by Council in 2009.

2009 DPP Page 7 of 30

these draft plans so that they can be considered for DPA by Council in 2009. Seven (7) residential plans of subdivision are proposed in this table with a total of 1034 potential units (40% detached and semi-detached and 60% townhouse and apartments).

The table entitled "Plans that were Draft Approved during 2008" shows plans of subdivision (or phases) that received Draft Plan approval by Council during 2008. Only one plan of subdivision was draft approved in 2008 resulting in 352 units (45% detached and semi-detached and 55% townhouse and apartments). Through the 2008 DPP, Council supported a total of 1140 units to be brought forward for consideration of draft plan approval in 2008. This number (1140) accounted for a number of units that were carried over from the previous year.

#### Schedule 4: Development Priorities Plan, Draft Approved and Preliminary Plans

This schedule consists of three (3) components and provides the details that generated the Summary provided in **Schedule 2**. The three components include:

- 1. A table showing the total number of potential dwelling units in Draft Approved and Preliminary Plans of Subdivision by geographic area of the City. (Please note the total number of dwelling units provided on this chart is the same as the total found on Schedule 2).
- 2. Tables showing the detailed land use breakdown of the individual Draft Plans of Subdivision by geographic area of the City. The headings and information provided in these tables are described in more detail in Section 4 of this report "Explanation of Columns and Headings".
- 3. Map of the City providing a visual presentation of the recommended priority and timing for the plans of subdivision.

Schedule 4 provides the detailed breakdown of plans of subdivision and expected timing of development.

2009 DPP Page 8 of 30

#### Schedule 5: Building Permits for New Residential Units

This table shows building permit activity for the last two years. The data for 2008 is reported until October 31st. Permit activity reached a record high of 1495 units in 2004 but declined in recent years to 836 units in 2006 and 930 in 2007. As of October 31, 2008, 976 permits have been issued within the entire City. It is anticipated that at year end there will be approximately 1050 permits for new dwelling units, with approximately 27% in the Built Boundary and 73% in the Greenfield area of the City.

#### Schedule 6: Residential Construction Activity

This chart shows residential construction activity in the City of Guelph over the last 20 years (1987-2008). **Schedules 5 and 6** are used by City Staff to monitor the number of units constructed in the City by year. Registration activity is a measure of the supply of potential units. Construction activity is a measure of the demand or absorption of the units that were previously registered in plans of subdivision and/or available through other infill sites.

In previous years, the Population Projections Report and the Development Charges Study were used for forecasting estimates and both assumed that the City would grow at a rate of approximately 1000 dwelling units per year for the years 2001 – 2006, 900 units per year from 2007 to end of 2010 and 650 from 2011 to 2027. However this year, new projections were approved as part of Guelph's Growth Management Strategy and a new background study for the Development Charges review. These new projections use a constant growth rate of 1.5% per annum to a population of 175,000 by 2031 and approximately 1000 new dwelling units per year until 2011, then approximately 1100 units until 2031.

The average permit activity from 2001 to 2007 for the City is 980 units per year (not including accessory apartments) which is in line with current population forecasts.

The building permit activity for the first 10 months of 2008 (976 units) and a projected year end total of approximately 1050 units (including accessory apartments) per year for the entire


2009 DPP Page 9 of 30

City which is consistent with the 1000 units per year contemplated by the Background Development Charges study and Growth Management Strategy.

The twenty (20) year average (1988-2007) for building permit activity is 860 units per year (not including accessory apartments) or 893 units per year (including accessory apartments).

The ten (10) year average (1998-2007) is 983 units per year (not including accessory apartments) or 1051 units per year (including accessory apartments).

#### Schedule 7 Table 1: Potential Development Summary – Short, Medium and Long Term

This table displays the potential dwelling units in three time frames: Short, Medium and Long Term. The short term supply includes lots and blocks that are registered and where building permits are readily available. The medium term supply includes lots and blocks in Draft Approved Plans that have not been registered. Long term supply includes lands designated for development where staff is reviewing preliminary plans or unofficial proposals. The Provincial Government, in its Provincial Policy Statement (PPS), requires a municipality to maintain at all times where new development is to occur, land with servicing capacity sufficient to provide at least a three-year supply of residential units available through lands suitably zoned to facilitate residential intensification and redevelopment and land in draft approved and registered plans (short and medium term). The current figures indicate that as of October 31, 2008, the City has approximately 5692 potential dwelling units in these draft approved and registered plan representing approximately a 5.7 year supply of growth, based on the growth projections.

A part of a commitment with the approval of the 2007 DPP, this table also provides a summary of infill townhouse and apartment sites in the City available for facilitate residential intensification and redevelopment as required by the PPS. These sites have approved zoning (in some cases with a holding zone) and located outside of registered plans.

Currently, the City of Guelph has approximately a 5.7 year supply of units in draft approved and registered plans; down from a 6.3 year supply in 2006.

2009 DPP Page 10 of 30

New for this year's DPP, these infill sites have been divided into the short and long term supply based on whether constraints such as being identified as a potential brownfield site or if the site is currently has a building on it that is being used.

For the short term supply, these infill sites could provide an additional 774 residential units or additional 0.8 years of supply, bringing the total short term supply to 4.2 years. In the long term, there are an additional 972 potential infill units or 1.0 additional years of supply.

#### Schedule 7 Table 2: Building Permits and Vacant Lots by Registered Plan of Subdivision

This table provides a listing of permit activity by Registered Plan of Subdivision together with information on the unconstructed units available to be built within each plan. New for for the 2009, the table has been defined into subdivisions identified as being within the Built Boundary or Greenfield areas as defined by the Provincial Growth Plan. The table also provides information on the percentage of permits issued from registered plans within the built boundary and Greenfield areas and the percentage of unconstructed units within the two areas.

For 2008, approximately 20% of the building permits from new subdivisions were issued within the Built Boundary. However, approximately 60% of the unconstructed (vacant) units were located within the built boundary. Most of these unconstructed units are contained within vacant multiple residential sites (Townhouses and Apartments). The Provincial Growth Plan requires that 40% of new development occur within the Built Boundary by 2015 and for every subsequent year thereafter.

#### Schedule 7 Map 1: Remaining Units by Registered Plan of Subdivision

This map presents a visual presentation of the location of unconstructed units by Registered Plan (61M Plans) presented in Schedule 7 Table 2.

#### Schedule 7 Map 2: Infill Townhouse and Apartment Sites

-		
-		
-		

2009 DPP Page 11 of 30

This map presents a visual presentation of vacant infill townhouse and apartment sites not included in Registered Plans of subdivision. These sites are considered to be part of the short term supply of unconstructed units.

New for the 2009 DPP, sites that have significant constraints have been identified on this map, including an identified brownfield or a site that currently has a building that is in use. These sites with significant constraints have been moved to medium-term supply to better reflect the likelihood that they will not be developed in the short term due to the added costs and complexity of development on such sites.

#### Schedule 8: Update on Water and Waste Water Flows

The City of Guelph allocates physical water and wastewater capacity at the time of registration as per an agreement with the Ministry of the Environment (MOE). With respect to draft plan approvals, the City must ensure that the planning commitment for sewage treatment capacity does not exceed the assimilative limits of the Speed River approved in 1998 as part of the Wastewater Treatment Strategy Schedule "C" Class Environmental Assessment. Environmental Services is in the process of updating the 1998 Class EA to confirm the ability of the Speed River to receive a 9,000 m³/day expansion in flow from the existing wastewater treatment plant.

Similarly, the City must ensure that the long-range water supply commitments to draft plans are below the rated capacity. In 2007, Environmental Services completed and Council approved the Water Supply Master Plan in principle to the year 2010. Climatic conditions, well interference and water quality influences are impacting upon the yield of the existing municipal water supply. The goal of the Water Supply Master Plan is the provision of an adequate and sustainable supply of water to meet the current and future needs of all customers. In September, 2007, the City received approval from the MOE of an Environmental Assessment (EA) to increase the water taking at the Arkell Spring Grounds by approximately 9,200 m³/day. With the EA approval, it is expected that a portion of this increased water supply capacity will be commissioned by 2011. The EA also recommends

Notes:		
		-
		_
		_
		_
		-
		-
		 _
		_
		_
		_
		-
		_
		_
		_
		_
	 	 _
		_

2009 DPP Page 12 of 30

implementation of conservation and efficiency strategies to ensure the best use of the City's existing water resources. In the past five years, conservation, efficiency and reduced sewer inflow/infiltration have allowed development to occur without significantly increasing annual water supply or wastewater treatment flows.

In addition to the water and wastewater capacity expansions proposed above, Environmental Services is in the process of developing a long term Wastewater Treatment Master Plan to address the needs of development in Guelph for the next 50 years. This master plan, in conjunction with the Water Supply Master Plan, will form part of the Local Growth Management Strategy which has been commenced by Community Design and Development Services.

The tables in **Schedule 8** provide the latest information on Water and Wastewater capacity. The tables are updated and included in the Development Priorities Plan on an annual basis. On an individual draft plan of subdivision application basis, staff will continue to confirm that the subdivision application is consistent with the approved Development Priorities Plan and therefore, the subdivision application would fall within the water and wastewater capacity criteria shown on the tables included in the approved Development Priorities Plan for the current year.

#### Schedule 9: Total Draft and Registered Plan Analysis

This schedule illustrates the relationship between the current supply of Draft Approved and Registered units in comparison to projected annual take up which is based on population projections. The first table shows the total supply by unit type. The second table hows how the overall supply has changed since the first DPP in 2001.

Notes:		

2009 DPP Page 13 of 30

#### 4 EXPLANATION OF COLUMNS AND HEADINGS IN SCHEDULE 4

The following is an explanation of the columns and headings found in the tables featured in Schedule 4. Schedule 4 is broken out into geographic areas of the City; Northeast, Northwest and South.

#### FILE NUMBER (DESCRIPTION)

The City file number and subdivision name are provided for each proposed plan of subdivision (e.g. Northeast Residential, 23T-98501, Watson East). (NB: the files are listed in chronological order from oldest to most recent).

#### **STATUS**

The files/subdivisions are either:

- 1. Draft Approved (City Council has approved).
- 2. Preliminary (Formal applications have been received and are being reviewed by City Staff).
- 3. Future (Unofficial Proposals have been received by City Staff, but no formal application has been made).

No development will be identified in the DPP until, at least, an Unofficial Proposal has been filed with the City.

#### RESIDENTIAL

The number of potential dwelling units from the residential portion of a subdivision, yet to be registered, is presented in four columns:

**D** = detached dwellings

**SD** = semi-detached dwellings

2009 DPP Page 14 of 30

Notes:

TH = townhouse dwellings\*
APT = apartment dwellings\*

\* The dwelling unit numbers for Townhouse and Apartment dwellings is based on the maximum densities permitted by the Zoning By-law. The actual number of dwelling units eventually built on individual properties may be less than the maximum densities allowed.

#### COMM, IND, INST,

The land area (in hectares) within plans of subdivision zoned or proposed for Commercial (COMM), Industrial (IND) and Institutional (INST) land uses.

#### **PARK**

The land area (in hectares) within plans of subdivision that is zoned for Parkland or is proposed to be dedicated to the City for Parkland. The phrase "Cash-in-lieu" is listed for those plans of subdivision where the City expects to receive a cash payment in lieu of a land dedication for parkland purposes.

#### DRAFT PLAN APPROVAL DATE

For "Draft Approved" plans, the date listed is the actual date of Draft Plan approval. For "Preliminary" and "Future Plans" the date listed staff's expectation of when that the plan of Subdivision may be presented to Council for consideration of Draft Plan approval. This year is not a commitment by Staff nor does it guarantee that City Council will support the plan in whole or in part. The year provided is an estimate by staff of when the subdivision will be ready to be reviewed by City Council after considering the factors influencing the consideration of Draft Plan approval. Schedule 3 provides a summary of the Draft Plans (or phases) that are anticipated to be considered for draft plan approval in 2009.

#### DC EXPENDITURE/REVENUE

2009 DPP Page 15 of 30

This column usually lists the expected revenue and expenditures from the hard service component of Development Charges (DCs) to construct the plan of subdivision. However, because the Development Charges By-law is currently in the process of being updated before rates are set for 2009, this column has been left blank in the 2009 DPP.

#### EXPECTED DEVELOPMENT

This column identifies the priority for registration given to the plan of subdivision or phases of the plan. The year in which the plan of subdivision (or phase) is likely to be registered and the potential number of dwelling units are shown. The individual plan will either be identified as 2009, 2010 or Post 2010. The information from this column is used to create the Summary Table in **Schedule 2**. The timing and phasing is also consistent with the map provided at the end of **Schedule 4**.

The expected development is reviewed on an annual basis and adjusted accordingly.

#### **5 FLEXIBILITY**

Subdivisions that are scheduled and approved to be registered in 2009 may not necessarily proceed. In some cases, registration does not proceed as the developer/owner may decide that the market conditions do not dictate the risk to service a particular development. In other cases, the time to clear various conditions (e.g. preparation and approval of a necessary Environmental Implementation report) may have been underestimated. Under these circumstances the DPP flexibility clause allows for development not currently approved to be registered in 2009 to be advanced. City Staff have the authority to move the registration of developments ahead (e.g. from 2010 to 2009) provided that the dwelling unit target will not be exceeded and any capital expense is already approved in the capital budget. The flexibility clause is applied using the following procedure:

Notes:			

2009 DPP Page 16 of 30

- 1. Evaluation of the registration status of plans of subdivision that are included in Schedule 4 for registration in the current DPP by the City Engineer and the Manager of Development and Parks Planning on or before June 30;
- 2. Re-allocation of unit counts from developments that have not signed and registered a subdivision agreement and posted a letter of credit by July 31; and
- 3. Consultation with developers who have submitted Engineering drawings for review and are prepared to sign a subdivision agreement but not included in Schedule 4 of the DPP for the current year to ascertain their ability to move forward on or before July 31.

Council approval is required if the requests for advancement will exceed the dwelling unit target or there is an impact on the capital budget. Under this scenario, Staff will review the request and prepare a report and recommendation to the Community Development and Environmental Services Committee of Council.

City staff meets regularly with the Guelph and Wellington Development Association and the Guelph and District Homebuilders to review the status of all development in the DPP and identify instances where the flexibility clause may be used.

#### 6 SUMMARY OF DEVELOPMENT ACTIVITY IN 2008

#### **Permit Activity**

Building permit activity remained fairly constant for the year 2008. A historic high was set in 2004 when 1495 permits were issued, but permits decreased between 2005-2007 to an average of 805 permits per year (not including accessory apartments). As of the end of October 2008 a total of 894 permits (not including accessory apartments) have been issued for new dwelling units, which is slightly higher that the past 3 years (see **Schedule 5**). The average permit activity from 2001 to 2007 for the entire City is 980 units per year (not including accessory apartments) which is very close to

Building permits for 894 new dwelling units were issued by October 31, 2008.

2009 DPP Page 17 of 30

the previous poppulation projection of 900 units per year and current projections of 1000 new dwelling units per year.

The building permit activity for the first 10 months of 2008 (894 units) with an estimated year end total of approximately 975 units (not including accessory apartments) per year for the entire City which is consistent with the 1000 units per year contemplated by the Growth Management Strategy (Current population projections estimate 1000 units until 2011 then an increase to approximately 1100 units til 2031).

The general reduction in permit activity over the last four years is consistent with other area Municipalities and seems to reflect a general weakening in demand in the residential marketplace. The Canadian Mortgage and Housing Corporation (CMHC) expects that rising home prices, greater choice in the resale home market and weaker labour markets in the Kitchener and Guelph area together with current economic uncertainties, will keep housing starts below the record highs recorded in the early 2000's. Single detached housing starts are expected to trend lower in 2009 but detached homes are expected to continue to be the product of choice for homebuyers. In the long term, the focus is expected to shift toward higher density forms of housing due to the Places to Grow Act focus on more compact development and the aging population's demand for smaller units.

Recent permit activity has continued to see a balanced supply of a full range of housing forms including townhouses and apartments. In 2005, 337 permits were issued for new townhouse and apartment dwellings representing approximately 39% of the total dwelling units; and in 2006, 331 permits (40%) were issued for multiple forms of residential accommodation. In 2007, 448 permits (47%) were issued for townhouses and apartments. These figures are consistent with the current policy of the City that encourages at least 40% of the dwelling units to be multiple residential forms (includes townhouses, apartments and accessory apartments). In 2008, this trend persisted and surpassed previous years as 57% of new residential building permits were for townhouses and apartments (See **Schedule 5**).

#### **Subdivision Registration**

2009 DPP Page 18 of 30

Registration activity was lower than anticipated based on the figures established in the 2008 DPP. Of the 10 registrations proposed for 2008, 2 plans were fully registered while 3 plans signed subdivision agreements allowing the commencement of servicing (see **Schedule 1**). Five (5) plans delayed registration and have been included in the allocation of units for registration in 2009 and 2010. The five (5) plans of subdivision that were registered in 2008 will result in the potential creation of 689 dwelling units. This overall figure is less than the 1059 dwelling units that were supported for registration by City Council (see **Schedule 1**). Registration activity in the **south** end included the second phase of Arkell Springs (61M-150), the second phase of Kortright East and Phase 4 of Victoria Gardens for a total of 542 potential units. Registration activity in the **east** end of the City included Phase 1B of the Morning Crest subdivision (61M-149) and Phase 6 of Watson East, for a total of 147 potential units. There was no registration activity in the **west** end of Guelph in 2008.

#### Approval of Draft Plans of Subdivision

The 2006 DPP was the first year that a schedule for plans of subdivision seeking Draft Plan approval (DPA) formed part of the DPP. This inclusion responded to a new policy supported by Council dealing with the phasing of new large-scale residential subdivisions. The policy requires that draft plan approval of residential subdivisions containing more than 200 potential dwelling units or greater than 10 hectares in area be brought forward for consideration in a logical phase or phases in keeping with the approved DPP.

In the 2008 DPP, 1140 units were proposed for Draft Plan Approval, including projects carried over from 2007. However, only one plan of subdivision achieved Draft Plan Approval in 2008. Phase 2 of Morning Crest was draft approved in 2008 and consists of a total of 352 potential units.

Three plans of subdivision were granted extensions to draft plan approval in 2008 to allow time to complete their plans. Mitchell Farm in the northwest of the City and Ingram and Northview Estates in the northeast area of the city all received 3 year extensions to 2011.

Zoning By-law Amendments and Condominium Approvals

A phasing policy for subdivisions was approved in 2005.

2009 DPP Page 19 of 30

With the 2009 DPP, staff have started to better monitor other development applications that add to our dwelling unit supply, including Zoning By-law amendments and Plans of Condominium outside of Plans of Subdivision. Staff have counted all applications that created more than 10 residential units. Approvals of these applications in 2008 are shown in **Schedule 1** (Part B). There were three zone changes and one condominium approved in 2008 that accounted for 459 new potential dwelling units. All of these approvals were within the Built Boundary, including approval for a detached dwelling condominium at 0& 11 Valley Road, semi-detached and townhouse units at 168 Fife Road, townhouse units at 35 Mountford Drive, and apartment units at 120 Westmount Road.

#### 7 FORECAST OF SUBDIVISION AND PERMIT ACTIVITY FOR 2009

Building permit activity in the residential sector is relatively uncertain. Like other Ontario cities, Guelph has generally experienced a reduction in residential permit activity in the past couple of years from the record high level set in 2004. There was a significant reduction from 2004 to 2005 (-42%) and a slight reduction again from 2005 to 2006 (-3%). In 2007, building permits increased by 8% to 945 permits.

In Guelph, the permit activity for 2008 was forecast to be consistent with or slightly less than the activity experienced in 2007. As of October 31, 2008 it was apparent that permit activity was going to be higher than that achieved in 2007, as 976 permits had already been issued. A key reason for this increase was the higher than average number of apartments constructed, with 335 new apartment units built. The range of housing types though was well-balanced, with approximately 40% of permits for single and semi-detached units, 18% for townhouses, 34% for apartments and 8% for accessory apartments.

The range and expected number of new permits is consistent with City population projections and the City's objective to provide a variety of housing options to meet the diverse housing needs within the community.

For 2009, residential permit activity is expected to trend lower, given current economic uncertainties. However, interest in obtaining draft plan approval and registration of various subdivisions remains

Building permit activity has decreased since 2004; this decrease is not unique to Guelph.

2009 DPP Page 20 of 30

strong. At the outset of the annual DPP review in August 2008, City staff received requests from the development community to register approximately 1400 potential dwelling units during 2009. The circulation of the draft 2009 DPP in October 2008 resulted in the development community's understanding of staff's proposed registration timing and there were few additional requests made to modify staff's recommendation for registrations in 2009. Staff's recommendation of a total of 1160 potential units for registration in 2009 is based on the objectives of the DPP and the following:

- 1. Council's approved growth rate of approximately 1000 units per year til 2011 (then 1100 units per year) as set out in the Growth Management Strategy population projections and the Background Development Charges Study.
- 2. The impact of the Provincial Places to Grow legislation and Growth Plan for the Greater Golden Horseshoe that places requirements on where future growth needs to occur (see discussion in Section 8).
- 3. The need to take a more conservative approach to approvals and registrations to ensure that anticipated capacity upgrades in the water and waste water systems are fully operational (see discussion in Section 3)
- 4. Registrations in recent years have been lower than anticipated, so the 1160 units for 2009 includes carryover, or registrations that did not happen in previous years. Lower than anticipated registrations in recent years mean that only 2296 potential units have been created over the last three years, or an average of 765 units per year (see **Schedule 1**, Part C).

Requests to register all or parts of 10 subdivisions are contained within the recommended dwelling unit target of 1160 dwellings contained on **Schedule 2** for the 2009 DPP (see Section 10 Conclusions and Recommendations) Six (6) registrations are expected in the east, three (3) in the south and one (1) in the west. Included within this recommendation are three plans of subdivision that were expected to be registered in 2008; Mitchell Phase 2, Hanlon Creek Business Park Ph 1 and Pergola (Commercial) Ph 1.

Staff expect that eight (8) preliminary plans of residential subdivision are likely to be ready to be presented to Council for consideration of Draft Plan approval in whole, or in part, during 2009 (see **Schedule 3**). The subdivisions (or parts thereof) that may be considered for Draft Plan approval in

Notes:		

2009 DPP Page 21 of 30

2009 include a total of approximately 1034 potential dwelling units. This number reflects staff's caution about approving draft plans of subdivision while trying to achieve the future population targets of 1000 units in a combination of plans of subdivision and infill projects to meet Guelph's requirements for growth within the Built Boundary under the Provincial Growth Plan. Our recommendation considers the potential units that did not achieve draft approval in 2008 and well as the only 98 units that were draft approved in 2007. The 2008 DPP identified that 1140 potential units could brought forward for consideration in 2008 but only 352 potential units actually were approved by City Council. Therefore, 788 potential units were carried forward into 2009 and form part of the 1034 units which could be considered for Draft Plan approval in 2009. The low number of plans that achieved Draft Plan approval and the healthy permit activity has reduced the overall supply of potential units in the short and medium term (within plans of subdivision) to a 5.7 year supply, which is the lowest in the history of the DPP. Even if all of the plans were able to be presented to Council for consideration of Draft Plan approval and did, in fact, get approved, the three year average for draft plan approvals would be 494 units (1484 divided by 3) which is less than the current population project forecast of 1000 units per year. This provides ample room for infill projects, via zone changes or plans of condominium to be considered by Council should they wish to proceed.

The number of plans highlighted for consideration is considerably less than the requests received by the development community. The recommendation also reflects the need to ensure that growth is consistent with Council's population projection target of 1000 units per year and considers the implications of the Growth Plan for the Greater Golden Horseshoe (see Section 8) and Guelph's Growth Management Strategy which are attempting to shift development focus to higher density opportunties within the Built Boundary.

#### 8 GROWTH MANAGEMENT AND THE FUTURE OF THE DPP

#### 8.1 Provincial Growth Plan for the Greater Golden Horseshoe

On June 16, 2006 the Province released the Growth Plan for the Greater Golden Horseshoe, 2006. This plan was prepared under the Places to Grow Act, 2005 as part of the Places to Grow initiative

Notes:	 	 _
		-
		-
		-
		-
		-
		-
		-
		-
		-
		-
		-
		-
		-
		-
		-
		_

2009 DPP Page 22 of 30

to plan for healthy and prosperous growth throughout Ontario. The new growth plan has significant implications for the future development of the City. Since the first DPP was prepared, it has been used effectively as a tool by City Council to manage the rate and timing of development from new plans of subdivision. As a result, City staff view the DPP as the logical tool to be modified to monitor the City's obligations under the Growth Plan for all development in the City. Of particular interest is that the Growth Plan establishes intensification and density targets for certain areas within municipalities. The Growth Plan also establishes population and employment projections for Guelph. The following discussion highlights some of the obligations under the Growth Plan and recommendations by City Staff on how the DPP could be modified to monitor these obligations.

#### **Intensification Target**

The Growth Plan establishes that single tier municipalities (like Guelph) will plan for a phased increase in the yearly percentage of residential intensification so that by the year 2015 generally a minimum of 40% of all new residential units occurring annually within each municipality will be within the defined built up area. The Minister of Energy and Infrastructure may review and permit an alternative minimum intensification target for a single-tier municipality located within the outer ring to ensure that the intensification target is appropriate, but it is expected that this requirement will impact the consideration of future development within the City.

Changes in the 2008 DPP include mapping that shows the approved Built Boundary, and building permits tracked by Built vs Greenfield in Schedule 5. Also, schedules and mapping were modified to show all potential residential developments (both infill and subdivisions) by Built or Greenfield area.

Further changes for the 2009 DPP related to Guelph's intensification target include Schedule 1 now tracking both subdivision registrations and approved zone changes and condominiums by Built Boundary or Greenfield area to get a more accurate count of newly created units. Potential subdivision activity is also being tracked by built or greenfield area in Schedules 2 and 3, as are building permits in Schedule 5.

Further strategy for achieving the intensification target will be developed through Guelph's Growth Management Strategy. With further modifications in future years, the DPP will act as the monitoring tool for achieving intensification and density targets.

#### **Density Targets**

 _

2009 DPP Page 23 of 30

The Growth Plan also specifies a set of density targets for the identified Urban Growth Centre (i.e., the downtown area) and the designated Greenfield area. The City of Guelph is one of the identified municipalities where a minimum density target (in this case 150 people and jobs per hectare) is to be achieved in the Urban Growth Centre. Similar to the establishment of the Built Boundary, the Ministry of Energy and Infrastructure has met with City Staff and recently established the boundary of the Urban Growth Centre in Downtown Guelph. Now that the boundary is in place, future DPPs can monitor development activity in this area.

The Growth Plan requires that the density target for the whole of the designated Greenfield area is to be not less than 50 residents and jobs combined per hectare. The density target is to be measured over the entire designated Greenfield area, not by individual project, and excludes provincially significant wetlands where development is prohibited. Census data, released every five years, will be used to monitor progress towards achieving the targets, although municipal data is expected to be used to supplement the census to obtain a count of jobs and residents that is as accurate as possible.

The 2009 DPP begins to track density by including the current proposed densities of plans of subdivision anticipated for draft plan approval in 2009 (see Schedule 3). Additional methods of tracking and determining appropriate densities will need to be included in the 2010 DPP once Growth Management Policies are finalized.

#### **Population Projections**

The population projections established by the Provincial Growth Plan are significantly higher for the City of Guelph than the previous City projections prepared by CN Watson and approved by City Council in 2003. Further, the projections contained in the Growth Plan must be used for planning and managing growth in the Greater Golden Horseshoe area. The approved population projection for the City of Guelph is 175,000 by the year 2031. This projection has been used in Guelph's Growth Management Strategy and the recently released Development Charges Background Study which estimates the City should grow by approximately 1000 new dwelling units per year. This is an increase from the previous studies which forecase growth by 900 units per year until 2011, followed by reductions in annual growth until 2021.

#### 8.2 Guelph's Growth Management Strategy and the DPP

-		
	 ·	

2009 DPP Page 24 of 30

Guelph's Growth Management Strategy is being developed in response to the challenges of managing growth and to meet the goals of the Provincial Growth Plan. Background studies and population forecasts have been completed, along with the deliniation of the Built Boundary and Urban Growth Centre in coordination with the Provincial Ministry of Infrastructure and Renewal

Further study is currently being completed by staff to determine policies to implement the Growth Management Strategy, including determining appropriate mix of housing types and densities to achieve this anticipated population within the City's current boundaries in a way that also satisfies the Provincial Growth Plan. This conformity exercise will be completed by June 2009, as conformity with the Provincial Growth Plan must be achieved within three years of the approval of the Growth Plan, which was June 2006.

A report on implementation of the Growth Management Strategy is expected in early 2009. This report will explain changes required to meet the goals of the Provincial Growth Plan and lay the framework for Growth Management Policies that will be incorporated into the City's Official Plan. It is anticipated that policies more stringent that the Provincial Growth Plan will be necessary to accommodate the projected population for Guelph within the current city boundaries. This would result in a significant change from current development types via policies requiring higher densities (higher than 50 people and jobs per hectare in Greenfield areas required by the Provincial Growth Plan) and a change to mix of housing types, with a greater percentage of multiple residential units (higher percentage of new units required to be townhouses and apartments, fewer single-detached dwelling units).

It is also likely that how new development in the City is monitored will change to ensure accurate information need to conform to the Growth Management Strategy policies and Provincial Growth Plan. The Development Priorities Plan is expected to continue to act as the primary tool for monitoring development activity, but additional changes are anticipated in the 2010 DPP to accommodate new Growth Management Policies.

2009 DPP Page 25 of 30

# 9 CIRCULATION OF DRAFT DPP TO THE DEVELOPMENT INDUSTRY

Staff communicate regularly with representatives of the Guelph Development Association (GDA) to monitor the approved "Development Priorities Plan". Regular quarterly meetings were reestablished during 2005 as part of the Development Application Review (DARP) initiative and the DPP was a regular agenda topic, among a number of issues associated with our development review process.

The Draft 2009 – Post 2010 DPP was circulated to the development community (owners/consultants and agencies) for comment on October 23, 2008. Following release of the draft, City staff met with the GDA representatives on November 17, 2008. At the meeting the GDA discussed several issues including:

- ♦ Implications of the Growth Management Strategy and the need to show how the DPP will be used to implement the intensification commitments set out in the Provincial Growth Plan in both the Built Boundary and Greenfield areas.
- ♦ Concern about potential increase in Development Charges in 2009 and the need to phase in increases in Development Charges over time.
- ♦ Concern about economic downturn and 2009 market forecast for housing demand.
- ♦ Need for a larger inventory of available units and a better mix of dwelling unit types

Individual responses received from the owners and consultants concerning the timing of a number of draft and preliminary plans and the DPP in general are included in **Schedule 10**.

A staff response to all of the comments and requests is provided on **Schedule 11**.

2009 DPP Page 26 of 30

#### 10 CONCLUSIONS AND RECOMMENDATIONS

The DPP continues to be an implementation tool for the City's Strategic goal of managing growth in a balanced sustainable manner. During 2008, the DPP was also effective in assisting staff in establishing priorities for the review and approval of new development from residential plans of subdivision.

#### **10.1** Registration Activity

Registration activity in 2008 was lower than anticipated but on target with population projections and dwelling unit forecast of 1000 units when potential units from zone changes and condominiums are included. The 2008 DDP supported the creation of up to 1059 potential dwellings units from new registered plans and 689 potential units were registered. From 2001 to 2008 a total of 7673 potential dwelling units were registered for an average of 959 units per year. This is in keeping with the previous Council approved population projection forecast which called for a growth of 1000 units per year from 2001-2006 and 900 units per year in 2007 and 2008. Current forecasts have returned to approximately 1000 units per year, but the focus has shifted from greenfield subdivision growth to balanced growth across the City in a variety of housing types. Staff have recommended registration activity for 2009 that reflects the Council approved population projection forecasts and also consider recent lower than anticipated registrations in order to ensure that adequate housing supply and mix of potential dwelling units are available.

#### **10.2 Building Permit Activity**

Residential building permit activity was slightly higher in 2008. The residential permit activity for 2008, a total of 894 units at the end of October is projected to be higher than the 862 permits issued for new units in 2007. Also of signficance is the much higher percentage of permits issued for multiples (57% were for townhouses and apartments) in 2008 than in 2007, which reflects the policies being developed for Guelph's Growth Management Strategy. The year end permits in 2008 are expected to exceed 900 units (not including accessory apartments). The 20-year average is 860 dwelling units per year as noted on **Schedule 6**.

2009 DPP Page 27 of 30

#### 10.3 Phasing Policy

The phasing policy (established in 2005) for large scale residential subdivisions is effective in introducing new potential dwelling units at a moderate rate into the medium term housing supply (plans with Draft Plan approval). During 2008, only one draft plan of subdivision containing 352 potential units received Draft Plan approval (see **Schedule 3**). In support of Council's direction to reduce the inventory of units in draft approved and registered plans, the 2009 DPP highlights plans (or phases of plans) anticipated to be presented to Council for the consideration of Draft Plan approval in 2009 (see also **Schedule 3**). These are the subdivisions where staff time and resources will be allocated to resolving issues so that they can be considered by City Council. If supported these subdivisions would add a potential 1034 dwelling units to the medium term supply. Given the recent low amount of draft approval activity in 2007 (only 98 units received Draft Plan approval) and 2008 (only 352 units), the staff recommendation is consistent with that of past DPPs in considering 1034 potential new units in 2009 to ensure that new development will meet the goals and policies being added to our Official Plan in 2009 to support Guelph's Growth Management Strategy and the Provincial Growth Plan.

A lack of new units receiving Draft Plan approval has reduced the medium term inventory of units from approximately 2617 units in the 2008 DPP to 2248 units in 2009.

There is an overall supply of short and medium term units of approximately 6.5 years of growth at 1000 units per year (see **Schedule 7**) which is the lowest inventory in the history of the DPP. Through careful management, the short and medium term supply of dwellings has been reduced from a high of 7600 units in 2003 to the current 6466 units.

In 2008 the DPP first included an inventory of zoned townhouse and apartment infill sites not included in Draft or Registered Plans. There were 1206 potential townhouse and apartment units within this category and these units were added to the short term supply of units because they were zoned. The 2009 DPP has included 2008 zone changes and condominiums that have created additional residential units (see **Schedule 1**, part B). In 2008, 459 additional potential units were were approved to add to the short term supply of units.

After discussion with the Development Community, staff have divided the inventory of zoned townhouse and apartment infill sites into short and medium term sites, based on knowledge of

2009 DPP Page 28 of 30

potential constraints to development. Potential brownfields and sites that have buildings that are currently in use have been moved to the medium term supply. In 2009, there are 774 units in short term supply and 972 units in medium term supply for a total of 1746 potential units available from infill multiple residential sites. The sites with constraints have also been added to the infill site identification map in **Schedule 7**.

#### 10.4 Water and Wastewater

An examination of the information regarding water and wastewater treatment flows (see **Schedule 8**) indicates that the City still has capacity to handle the commitments for the future dwelling units currently registered and draft plan approved.

The data indicates that the current wastewater treatment plant has the capacity for the registration of an additional 6600 units of residential development, which equates to 7.4 years of growth based on the population projections. For water, the data indicates a current capacity to register an additional 2800 dwelling units, which equates to a 3.7 year supply. In addition, long range forecasting shows the City has sewage treatment capacity for approximately 10,016 additional residential units and water capacity for 3,665 units.

#### 10.5 Recommendations

City staff recommend that the 2009 Development Priorities Plan (DPP) be approved (Schedules 2, 3 and 4) and used as a guide to manage the rate and timing of development for the next year. The 2009 DPP recommends that Council support the creation of up to 1160 potential dwelling units from the registration of plans in 2009 (See **Schedule 2**). This figure is the higher than last year's recommended total but reflects lower subdivision registration numbers in recent years.

- 1. The DPP needs to respond to population projections in the Growth Management Strategy, which recommends the creation of approximately 1000 potential new units from each year til 2031.
- 2. The Growth Plan for the Greater Golden Horseshoe now generally requires that by the year 2015, 40% of new growth occur within the built up areas of Cities. The final minimum requirement will be spelled out in the final recommendations for the Local Growth Management Strategy following discussions with the Ministry of Energy and

The 2009 DPP recommends support for the creation of up to 1160 dwelling units from the registration of plans in 2009.

2009 DPP Page 29 of 30

Infrastructure. However, since most of the new subdivision activity identified by the DPP is expected to be identified beyond the built boundary (i.e. Greenfield area) there is the need to take a more conservative approach to Greenfield approvals and commitments made to achieve the intensification target.

Included in the 1160 potential units is a carryover of 128 units that were identified for registration in 2008. If these units are removed, 1032 new units are included in the recommendation. In the recommendation, consideration was also given to the registration activity in the past two years. In 2008, 689 potential units were registered and in 2007, 959 potential units were registered. The two year average is 824 units per year. Both the number of potential new units (1160) and the average of the past two years are consistent with the current forecast of approximately 1000 units per year.

The breakdown of the components of the 1160 dwelling units is 391 detached, 200 semi-detached, 404 townhouses and 165 apartment units. If these registrations are endorsed, the City will continue to have a sufficient supply of lots and blocks in registered plans to respond to market needs and trends and maintain a competitive market place in terms of pricing. In terms of short-term supply, there are 3444 potential units (as of October 31, 2008) currently available for building permits in registered plans. This overall number is up from last year's DPP (3058 units). The addition of the 774 potential units in infill townhouse and apartment site pushes this total to 4218 potential units. The majority of potential units in the short term supply, approximately 2879 units (68%) are in potential multiple residential projects (**Schedule 7**).

This year's DPP also recommends a number of plans for consideration of draft plan approval in 2009 (see **Schedule 3**). Included in the plans are approximately 1034 future dwelling units. This number reflects that only 98 units received Draft Plan approval in 2007 and 352 units in 2008. In 2009, draft Plans of Subdivision will need to meet the goals of the Provincial Growth Plan as well as new City of Guelph Growth Management Strategy policies; including increased development within the Built Boundary and meeting higher densities within Greenfield Subdivision development.

City Staff have made several changes to the DPP this year in response to our commitments under the Growth Plan for the Greater Golden Horseshoe and Guelph's Growth Management Strategy. Further changes will be incorporated next year to better monitor development data.

2009 DPP Page 30 of 30

### **SCHEDULE 1**

# NUMBER, TYPE AND DISTRIBUTION OF POTENTIAL UNITS BETWEEN OCTOBER 31, 2007 AND OCTOBER 31, 2008

#### A. IN REGISTERED PLANS OF SUBDIVISION

Northwest					
Plan # and Name	Detached	Semi-detached*	Townhouses*	Apartments*	Total
none					
SUBTOTAL	0	0	0	0	0
Northeast					
Plan # and Name	Detached	Semi-detached*	Townhouses*	Apartments*	Total
61M-149 Almondale Ph 1B	12	0	0	0	12
Watson East Ph 6	12	0	6	117	135
SUBTOTAL	24	0	6	117	147
South					
Plan # and Name	Detached	Semi-detached*	Townhouses*	Apartments*	Total
61M-150 Arkell Springs Ph 2	50	0	72	0	122
Kortright East Ph 2	101	0	160	0	261
Victoria Gardens Ph 4	0	0	30	129	159
SUBTOTAL	151	0	262	129	542
In Built Boundary	50	0	72	0	122
In Greenfield	125	0	196	246	567
Total Units Registered in 2008	175	0	268	246	689
Units Approved in 2008 DPP	392	32	300	335	1059

#### **B. THROUGH APPROVED ZONE CHANGES AND CONDOMINIUMS**

Northwest					
File # and Name	Detached	Semi-detached*	Townhouses*	Apartments*	Total
ZC0615 168 Fife Rd	0	4	10	0	14
ZC0715 120 Westmount Rd	0	0	0	300	300
SUBTOTAL	0	4	10	300	314
Northeast					
File # and Name	Detached	Semi-detached*	Townhouses*	Apartments*	Total
ZC0714 35 Mountford Dr	0	0	124	0	124
SUBTOTAL	0	0	124	0	124
South					
File # and Name	Detached	Semi-detached*	Townhouses*	Apartments*	Total
23CDM07503 0 & 11 Valley Road	21	0	0	0	21
SUBTOTAL	21	0	0	0	21
In Built Boundary	21	4	134	300	459
In Greenfield	0	0	0	0	0
Total Additional Units in 2008	21	4	134	300	459

#### 2008 TOTALS (A+B)

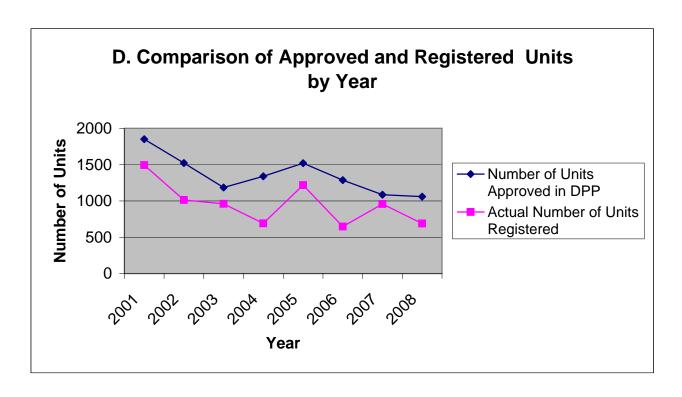
In Built Boundary	71	4	206	300	581
In Greenfield	125	0	196	246	567
Total New Units in 2008	196	4	402	546	1148

<sup>\*</sup> Semi-detached numbers are unit counts

<sup>\*</sup>Townhouses and apartments based on approved zoning

#### C. COMPARISON OF ACTUAL AND APPROVED REGISTRATIONS BY YEAR

	Detached	Semi-detached*	Townhouses*	Apartments*	Total
ACTUAL OVERALL TOTAL (2008)	175	0	268	246	689
APPROVED 2008 DPP	392	32	300	335	1059
ACTUAL OVERALL TOTAL (2007)	590	114	255	0	959
APPROVED 2007 DPP	662	64	361	0	1087
ACTUAL OVERALL TOTAL (2006)	522	0	126	0	648
APPROVED 2006 DPP	855	106	326	0	1287
ACTUAL OVERALL TOTAL (2005)	759	128	331	0	1218
APPROVED 2005 DPP	1056	140	324	0	1520
ACTUAL OVERALL TOTAL (2004)	315	66	211	100	692
APPROVED 2004 DPP	805	85	349	100	1339
ACTUAL OVERALL TOTAL (2003)	774	60	126	246	960
APPROVED 2003 DPP	926	134	125	0	1185
ACTUAL OVERALL TOTAL (2002)	567	120	127	199	1013
APPROVED 2002 DPP	1002	152	168	199	1521
ACTUAL OVERALL TOTAL (2001)	575	84	410	425	1494
APPROVED 2001 DPP	790	166	449	446	1851



### **SCHEDULE 2**

## SUMMARY OF 2009-POST 2010 PROPOSED STAGING DWELLING UNIT TARGETS

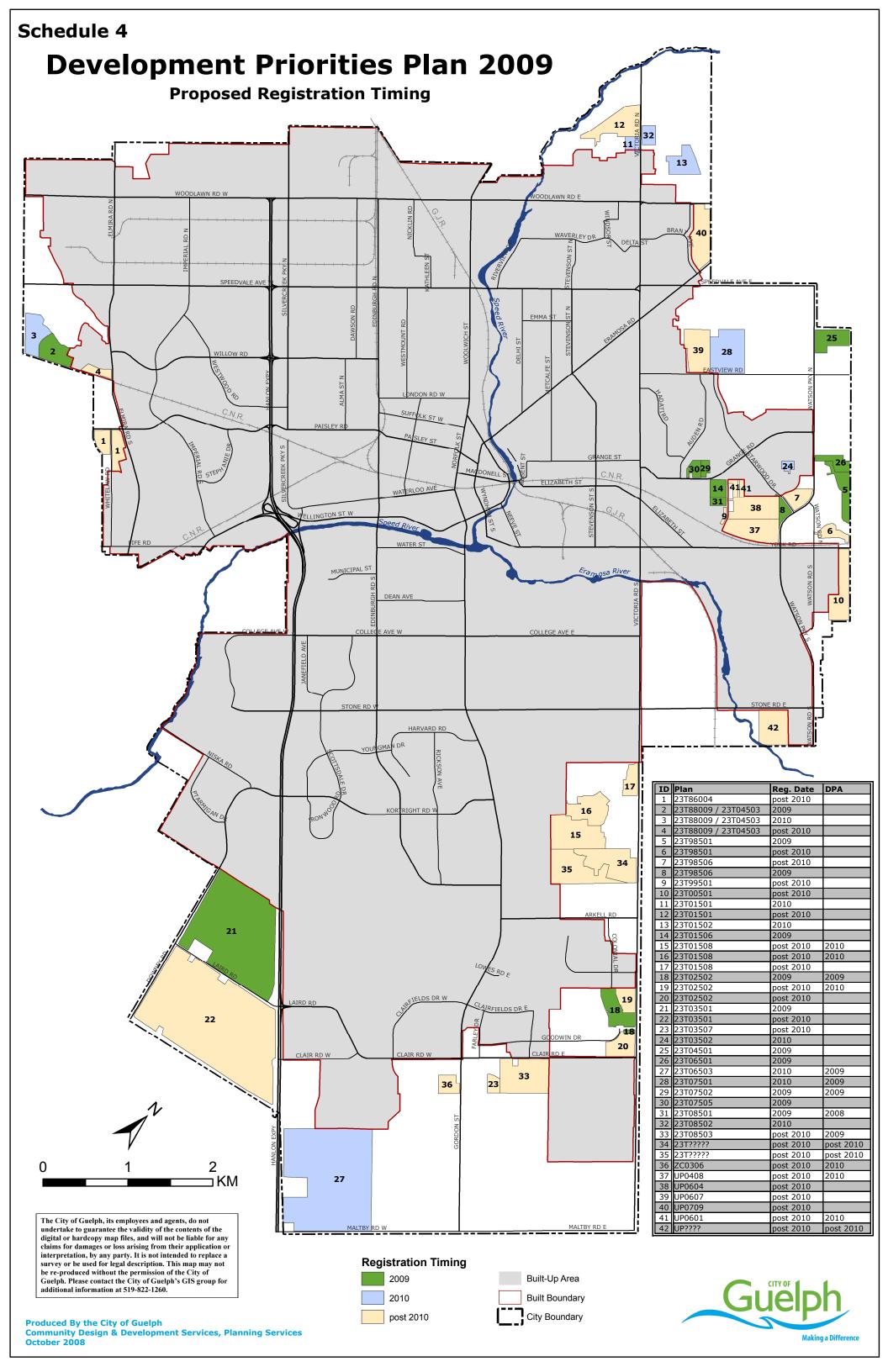
Sector	Single	Semi- Detached	Townhouses	Apartments	Total			
		Detached						
2009 Proposed Registrations								
Northeast	248	168	249	165	830			
Northwest	98	32	32	0	162			
South	45	0	123	0	168			
Subtotal	391	200	404	165	1160			
In Built Boundary	98	74	100	0	272			
In Greenfield	293	126	304	165	888			
	2010 Anticin	oted Begietretie	.no					
Northeast	243	ated Registration 24	119	127	513			
Northwest	117	0	50	0	167			
South	0	0	0	0	0			
Subtotal	360	24	169	127	680			
In Built Boundary	23	0	0	0	23			
In Greenfield		24	169	127	657			
			,					
	Post 2010 Ar	nticipated Regis	trations					
Northeast	521	68	466	158	1213			
Northwest	0	0	0	877	877			
South	850	72	645	430	1997			
Subtotal	1371	140	1111	1465	4087			
In Built Boundary	20	0	0	356	376			
In Greenfield	1268	112	1057	1109	3546			
2009 DPP OVERALL	2122	364	1684	1757	5927			
2008 DPP OVERALL	2297	486	1841	2354	6978			
2007 DPP OVERALL	2780	486	1739	2253	7258			
2006 DPP OVERALL	3082	450	1848	1964	7344			
2005 DPP OVERALL	3767	646	2198	2013	8624			
2004 DPP OVERALL	3867	734	2012	2071	8684			
2003 DPP OVERALL	4132	806	1752	1935	8625			
2002 DPP OVERALL	4141	831	1628	2127	8727			

# **SCHEDULE 3**

# **Draft Plan Approval Activity**

Plans Anticipated to be Considered for Draft Plan Approval in 200 Single   Semi-   Townhouses   Apartments   Total													
Northeast	Single	Semi- Detached	Townhouses	Apartments	Total	Density p+j/ha							
23T-07502													
294-316 Grange Rd	6	34	22	0	62	80							
23T-07505													
300 Grange Rd	14	0	78	0	92	76							
23T-08501													
Cityview-Bolzon	29	16	0	0	45	67							
23T-07501													
Grangehill Ph 7	120	24	36	77	257	62							
23T-08502													
Victoria North	0	0	83	0	83	75							
Total Northeast	169	74	219	77	539								
Northwest													
none													
South													
23T-02502													
Westminister Woods East Ph 4	85	0	272	0	357	TBD							
23T-08503													
Dallan Ph 1	80	0	58	0	138	TBD							
23T-06503													
Southgate Business Park	0	0	0	0	0	TBD							
Total South	165	0	330	0	495								
Overall Total	334	74	549	77	1034								
Total in Built Boundary	49	50	100	0	199								
Total in Greenfield	285	24	449	77	835								

Plans that were Draft Approved during 2008												
	Single	Semi-	Townhouses	Apartments	Total							
Northeast		Detached										
23T-04501												
Morning Crest	68	94	25	165	352							
Total Northeast	68	94	25	165	352							
Northwest												
none												
South												
none												
Overall Total	68	94	25	165	352							
In Built Boundary	0	0	0	0	0							
In Greenfield	68	94	25	165	352							



### Sector

			Res	sidential						Draft Plan	DC	Expected
File # (Description)	Status	D	SD	TH	APT	Comm (ha.)	Ind (ha.)	Inst (ha.)	Park (ha.)	Approval Date	Expenditure/ Revenue	Development
23T-86004 West Hills	Draft Approved				521	3.52			TBD	12/23/1987	TBD - See report pg 18 for more details	Post 2010
Servicing Comments:	Requires extension of	existing s	ervices.									
Timing Comments:	Developer is reviewing park (size to be determined)	•	•	•		•			•	•	ich will include a	
23T-88009 23T-04503 Mitchell Farm	Draft Approved	215	32	82	356		4.688		0.213	6/1/1997 5/13/2005 ext. 5/13/2008		Phase 2009 (98 D, 32 SD, 32 TH) Phase 2010 (117 D, 50 TH)
Servicing Comments:	Requires extension of	existing s	ervices. St	orm sewer o	versizing (SV	V0023).						Phase Post 2010
Timing Comments:	Registration of next pl	hase will al	low constr	uction of par	k that also se	erves the ac	djacent nei	ghbourhood	d.			(356 A)

# Sector

# Northeast Industrial

			Res	idential						Draft Plan	DC	Expected
File # (Description)	Status	D	SD	ТН	APT	Comm (ha.)	Ind (ha.)	Inst (ha.)	Park (ha.)	Approval Date	Expenditure/ Revenue	Development
23T-00501 Warner Custom Coating	Preliminary Part Zoning Approved						13.91 4.887			Post 2009	TBD	Post 2010
Servicing Comments:	Extension of watermai York Road via Airpark					on Airpark F	Place. Exte	ension of se	rvices on Air	rpark Place. Storm w	ater outlet for	
Timing Comments:	None.											

#### Sector

		Residential								Draft Plan	DC	Expected
File #	Status	D	SD	TH	APT	Comm	Ind	Inst	Park	Approval	Expenditure/	Development
(Description)						(ha.)	(ha.)	(ha.)	(ha.)	Date	Revenue	
23T-98501 / 23T06501 Watson Creek/Walkover	Draft Approved	82		124			2.884		part cash in lieu	3/20/2001 (3 year extension to 2007/03/20)	TBD - See report pg 18	Phase - 2009 (82D, 124 TH) Last Phase (industrial)
Servicing Comments:	Extension of existing	services. V	Vatson Roa	ad upgra	des requir	ed.				(3 year extension to 2010/03/20)	for more details	Post 2010
Timing Comments:	Watson Road from G	atson Road from Grange Road to Eastview Road approved in 2002 Capital Budget (RD0080).										
23T-98506 Guelph Watson 5-3 (Grangehill Phase 5)	Preliminary	61		69	54				0.428	Phase 1 - 2009 Phase 2 - Post 2010	TBD	Phase 1 - 2009 (30 TH, 54 APT) Phase 2 - Post 2010 (61 D, 39 TH)
Servicing Comments:	Extension of existing	services.										(61 D, 39 111)
Timing Comments:	Needs an amendmen	it to the Zoi	ning By-lav	٧.								
23T-99501 / 23T-96501 Valeriote and Martini	Draft Approved	20							cash in lieu	11/23/2000 extension to 11/21/2009	TBD	Post 2010
Servicing Comments:	Requires services fro	m Cityview	Drive. Upo	grades to	Cityview	Drive requ	ired.					
Timing Comments:	Sanitary and water se	ervicing for	Cityview D	rive iden	tified as a	Local Imp	rovement F	Project (WS	60032, WW0022)			

#### Sector

		Residential						Draft Plan DC Expect					
File # (Description)	Status	D	SD	TH	APT	Comm (ha.)	Ind (ha.)	Inst (ha.)	Park (ha.)	Approval Date	Expenditure/ Revenue	Development	
23T-01501 Ingram	Draft Approved	78		72	50					9/6/2002 3 year extension to 9/6/2008	TBD	Phase 4 2010 (44D, 50 APT) Phase 5 post 2010	
Servicing Comments:	Requires Victoria Roa station/forcemain con			d extensi	on of wate	ermain. Pun	nping			3 year extension to 06/09/2011		(34D, 72T)	
Timing Comments:	Victoria Road North เ	ıpgrade ap	proved in	2003 Ca	pital Budg	jet (RD0073	3). Victoria	Road foreca	sted for construc	ction in 2011.			
23T-01502 Northview Estates	Draft Approved	56								9/6/2002 3 year extension to 9/6/2008	TBD	Phase 3 - 2010 (56D)	
Servicing Comments:	Requires Vic		North upo n/forcema				nain. Pump	ing		3 year extension to 06/09/2011			
Timing Comments:	Victoria Road North ι	ıpgrade ap	proved in	2003 Ca	pital Budg	jet (RD0073	3). Victoria	Road foreca	sted for construc	ction in 2011.			
23T-01506 Cityview and Grange	Draft Approved	49	24						cash in lieu	3/4/2005 2 year extension to 3/4/2010	TBD	2009	
Servicing Comments:	Requires extension o	f existing s	ervices ar	nd require	es service	s from Cityv	view Drive.			3/4/2010			
Timing Comments:	Sanitary and water se	ervicing for	Cityview	Drive ide	ntified as	a Local Imp	rovement l	Project (WS	0032, WW0022).	. A red line amendment is n	ecessary		

#### Sector

		Residential								Draft Plan	DC	Expected
File # (Description)	Status	D	SD	TH	APT	Comm (ha.)	Ind (ha.)	Inst (ha.)	Park (ha.)	Approval Date	Expenditure/ Revenue	Development
23T-03502 58-78 Fleming Road	Draft Approved	23							0.31 & cash in lieu	7/14/2006	TBD	2010
Servicing Comments:	Requires extension of	f existing s	ervices.									
Timing Comments:	N/A											
23T-04501 340 Eastview Rd Almondale Homes / Morning Crest	Draft Approved	68	94	25	165	1.49				9/2/2008	TBD	Phase 2 - 2009
Servicing Comments:	Requires extension of	f existing s	ervices a	nd update	s to Wats	on Pkwy.						
Timing Comments:												
23T-07501 Grangehill Ph 7	Preliminary	120	24	36	77				TBD	2009	TBD	2010
Servicing Comments:												
Timing Comments:	Requires Draft Plan a	pproval. A	revised p	lan is exp	ected whi	ch will requ	ire further	public proc	ess.			
23T-07502 294-316 Grange Rd	Preliminary	6	34	22					TBD	2009	TBD	2009
Servicing Comments:	Coordination with adja	acent plan	needed									
Timing Comments:	Requires Draft Plan A	pproval.										

#### Sector

			Reside							Draft Plan	DC	Expected
File # (Description)	Status	D	SD	TH	APT	Comm (ha.)	Ind (ha.)	Inst (ha.)	Park (ha.)	Approval Date	Expenditure/ Revenue	Development
(Description)						(IIa.)	(IIa.)	(IIa.)	(IIa. <i>)</i>	Date	Revenue	
23T-07505 300 Grange Rd	Preliminary	14		78					TBD	2009	TBD	2009
Servicing Comments:	Coordination with adj	acent plan	needed									
Timing Comments:	Requires Draft Plan A	Approval.										
23T-08501 Cityview-Bolzon	Preliminary	29	16						TBD	2009	TBD	2009
Servicing Comments:												
Timing Comments:	Requires Draft Plan A	Approval.										
23T-08502 Victoria North	Preliminary			83		1.24			cash in lieu	2009	TBD	2010
Servicing Comments:	Requires Victoria Roa	ad North up	ograde and	d extensio	n of wate	ermain.						
Timing Comments:	Requires Draft Plan A	Approval. V	ictoria Ro	ad N upgr	ade appr	oved in 200	3 Capital E	Budget (RD	0073). Victoria Ro	ad is forecasted for constr	ruction in 2011.	
UP0408 Cityview and Watson	Future	92		22					0.4	Post 2009	TBD	Post 2010
Servicing Comments:	Part of lands require	sanitary ou	ıtlet throug	ıh adjacer	it lands (A	Armishaw).	Upgrades	to Cityview	Drive required.			
Timing Comments:	Requires submission	of applicat	tion for dra	ıft plan ap	proval. R	equires CN	approval a	and an EIS.				

#### Sector

			Reside	ential				Draft Plan	DC	Expected		
File # (Description)	Status	D	SD	TH	APT	Comm (ha.)	Ind (ha.)	Inst (ha.)	Park (ha.)	Approval Date	Expenditure/ Revenue	Development
UP0601 Tivoli/Stockford Rd	Future	12	26	26					TBD	Post 2009	TBD	Post 2010
Servicing Comments:												
Timing Comments:	Requires submission	of applicati	on for zoi	ning amen	dment ar	nd draft plar	n of subdiv	sion.				
UP0604 55 Cityview Drive (Fierro Dev)	Future	153	42	62					0.36	Post 2009	TBD	Post 2010
Servicing Comments:												
Timing Comments:	Requires submission	of applicati	on for zoi	ning amen	dment ar	nd draft plar	n of subdiv	sion.				
UP0607 66-82 Eastview Road	Future	8		120					TBD	Post 2009	TBD	Post 2010
Servicing Comments:												
Timing Comments:	Requires submission of application for zoning amendment and possible draft plan approval. Environmental Impact Study required due to proximity to provincially significant wetland.											
UP0709 Woodlawn/Eramosa	Future	135		111	18	_	_	_	TBD	Post 2009	TBD	Post 2010
Servicing Comments:												
Timing Comments:	Requires submission	of applicati	on for zoi	ning amen	dment ar	nd draft plar	n of subdiv	sion.				

# Sector

# South Industrial

			Res	idential						Draft Plan	DC	Expected
File # (Description)	Status	D	SD	TH	APT	Comm (ha.)	Ind (ha.)	Inst (ha.)	Park (ha.)	Approval Date	Expenditure/ Revenue	Development
23T-03501 (SP-0201) Hanlon Creek Business Park	Preliminary			21			167		Trails in lieu	11/9/2006	TBD	Phase 2009 Phase Post 2010
Servicing Comments:	Extension of existing SW0007, WW0036, V						quirements	. Waterma	ain extension t	from east side of H	lanlon. SS0002,	
Timing Comments:	Minutes of Settlemer dependent on MTO of						, 2006. Tim	ning for dev	elopment bey	ond the first phase	e will be	
23T-06503 Southgate Business Park	Preliminary						50		Cash in lieu	2009	TBD	2010
Servicing Comments:												
Timing Comments:	Timing for developme Expressway intersect forcasted for constru	tion, includ	ing upgrad	ing Maltby fr			•					

### **DRAFT SCHEDULE 4 Continued**

# **Development Priorities Plan: Draft Approved and Preliminary Plans**

### Sector

# South

			Resid	dential						Draft Plan	DC	Expected
File # (Description)	Status	D	SD	TH	APT	Comm (ha.)	Ind (ha.)	Inst (ha.)	Park (ha.)	Approval Date	Expenditure/ Revenue	Development
23T-01508 Kortright East (Pine Meadows)	Part Draft Approved Preliminary	375	28	186	400	0.873		2.131	3.014	1/3/2006 post 2009	TBD	Phase Post 2010 (176 D, 28 SD) Phase Post 2010 (199 D, 26 TH) Phase Post 2010
Servicing Comments:	Requires sanitary outle Sewer to be constructed								rity sanitary o	outlet to Speed River	Trunk Sanitary	(160 TH, 400 APT)
Timing Comments:	Kortright Road collecto	forecaste	d for 2008	in 2007 C	apital Budç	get (RD0070	0). Victoria	Road foreca	sted for 2010	0 in 2007 Capital Bud	get (RD0078).	
23T-02502 Westminister Woods East	Preliminary	85		404	144					Part 2009	TBD	Phase 2009 (45 D, 123 TH) Phase 2010
Servicing Comments:	Extension of existing so	ervices rea	uired									(40 D, 149 TH)
Controlling Commission		,,,,,,,,,,,,,,,,,,,,,,,,,,,,,,,,,,,,,,										Phase Post 2010 (132 TH, 144 APT)
Timing Comments:	Draft plan approval req	uired for ne	ext phases	s. Revised	submissio	n and stagir	ng strategy	is being con	sidered.			
23T-03507 Pergola	Draft Approved			91		5.38			0.446	5/26/2006	TBD	Phase 1a 2009 (Commercial)
Servicing Comments:	Sanitary sewer outlet c			•		•	ive.					Phase Post 2010
Timing Comments:	Gordon Street, south o	Clair, imp	rovements	s forecaste	d for 2009	in 2009 Ca	pital Budge	t (RD0114).				

### **DRAFT SCHEDULE 4 Continued**

# **Development Priorities Plan: Draft Approved and Preliminary Plans**

### Sector

# South

			Reside	ntial						Draft Plan	DC	Expected
File # (Description)	Status	D	SD	ТН	APT	Comm (ha.)	Ind (ha.)	Inst (ha.)	Park (ha.)	Approval Date	Expenditure/ Revenue	Development
23T-08503 Dallan	Preliminary	148		58	97				0.868	part 2009	TBD	Phase 1 - Post 2010
Servicing Comments:	May require servicing the servicing report require		ola/adjace	nt lands. I	Developin	g part of lar	nds may red	quire water	pressure boos	ster system. Detailed		
Timing Comments:	Requires Draft Plan Ap	proval.										
23T-?? Victoria Park West	Preliminary	99	16	59	266				TBD	Part 2010	TBD	Phase 1 - Post 2010
Servicing Comments:	Detailed servicing repo	rt required.										
Timing Comments:	Requires Draft Plan ap	proval. Victo	ria Road fo	orecasted	for 2010 i	n 2007 Cap	oital Budge	t (RD0078).				
ZC0306 1897 Gordon St - Thomasfield Homes	Preliminary	33		36	67				0.26	2010	TBD	Post 2010
Servicing Comments:	Gordon St services and a water booster station.		required. [	Developm	ent of a po	ortion of the	lands will	require the	construction o	of either a new water	pressure zone or	
Timing Comments:	Requires approval of Zi (RD0114). South end Ir								n forecasted fo	or 2009 in 2006 Capi	tal Budget	
UP0802 Glenholme Dr Ext	Preliminary	34		24	0				TBD	Post 2010	TBD	Post 2010
Servicing Comments:												
Timing Comments:												

**SCHEDULE 5** 

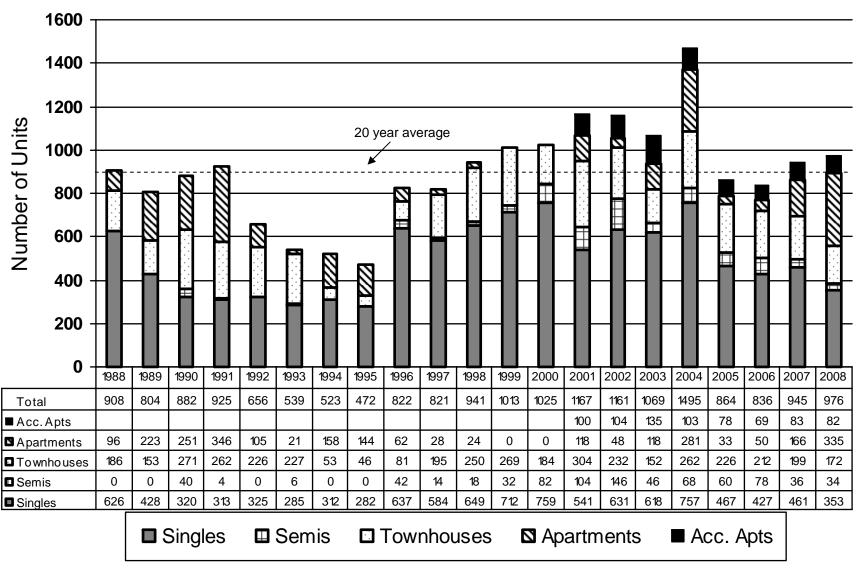
# Building Permits For New Residential Units by Dwelling Unit Types as of October 31, 2008

Month		igle- iched		mi- ched	Townl	houses	Apar	tments		ssory		lding t Totals	Demol	litions	Net -	Totals
	2008	2007	2008	2007	2008	2007	2008	2007	2008	2007	2008	2007	2008	2007	2008	2007
January	22	20	4	0	23	15	117	0	5	8	171	43	1	1	170	42
February	43	25	0	4	8	34	55	0	8	4	114	67	0	2	114	65
March	35	51	0	4	6	36	0	0	6	4	47	95	1	1	46	94
April	50	43	8	6	7	9	0	0	7	7	72	65	0	1	72	64
Мау	55	63	6	2	5	39	0	34	8	6	74	144	1	3	73	141
June	41	48	2	0	10	22	47	0	11	12	111	82	2	2	109	80
July	38	53	2	4	8	7	6	0	8	6	62	70	1	0	61	70
August	19	39	4	2	23	4	55	84	11	13	112	142	0	3	112	139
September	26	29	6	6	26	18	55	1	7	10	120	64	0	0	120	64
October	24	36	2	8	56	0	0	0	11	8	93	52	3	1	90	51
November		32		0		15		47		2	0	96		1	0	95
December		22		0		0		0		3	0	25		0	0	25
Totals	353	461	34	36	172	199	335	166	82	83	976	945	9	15	967	930

Source: Building Permit Summaries, Community Design and Development Services

Distribution of Peri		U	nits		Total	<b>2008</b> % of Total	<b>2007</b> % of Total	Averaged % of Total Units		
Places to Grow Areas (2008)		D	SD	TH	APT		Units	Units	(2007-2008)	
Permits within the Bu	uilt Boundary:	69	4	48	123	244	27.29%	55.04%	40.59%	
Permits within the Greenfield Area:		284	30	124	212	650	72.71%	44.96%	59.41%	
Total Permits:		353	34	172	335	894	100.00%	100.00%	100.00%	

# Schedule 6 Residential Construction Activity by Unit Type City of Guelph 1988-2008



Source: City of Guelph Building Permit Summaries Accessory apartments tracked beginning in 2001 20 Year Average (1988 – 2007): 860 without acc apts. 893 with acc apts.

Schedule 7 -Table 1

Potential Development Summary - Short, Medium and Long Term
October 31, 2008

	Singles	<u>Semis</u>	<u>Townhouses</u>	<u>Apartments</u>	<u>Total</u>	# of Year Supply*
Total Short Term	1223	116	1117	1762	4218	4.2
Registered Plans of Subdivision	1223	116	882	1223	3444	3.4
Infill Townhouse and Apartment Sites	0	0	235	539	774	0.8
Total Medium Term	591	150	636	1843	3220	3.2
Draft Plans of Subdivision	591	150	415	1092	2248	2.2
Infill Townhouse and Apartment Sites	0	0	221	751	972	1.0
Total Long Term	1531	214	1186	665	3596	3.6
Preliminary Plans & Unofficial Proposals	1531	214	1186	665	3596	3.6
Overall Total	3345	480	2939	4270	11034	11.0
Total Draft and Registered Plans	1814	266	1297	2315	5692	5.7
Total Short and Medium Term	1814	266	1753	3605	7438	7.4
Previous	S DPP's - To	otal Draft an	nd Registered Pla	nns		
DPP 2008	1796	180	1320	2379	5675	6.3*
DPP 2007	2145	266	1364	2511	6286	<b>7</b> *
DPP 2006	2123	310	1441	2440	6320	7
DPP 2005	2227	430	1544	2344	6545	7.3
DPP 2004	2481	425	1348	2330	6584	7.3
DPP 2003	2958	515	1660	2463	<i>7</i> 596	8.4
DPP 2002	2851	518	1213	2059	6641	7.4
DPP 2001	3230	372	1144	2151	6897	7.7

<sup>\*</sup>Years of Supply are based on Current Growth Projections of 1000 units per year, except in 2007-2008, when 900 units per year were used. Starting in 2011, population projections show an increase to 1100 units per year.

Schedule 7 Table 2

Building Permits and Vacant Lots by Registered Plan of Subdivision within the Built-Up Area

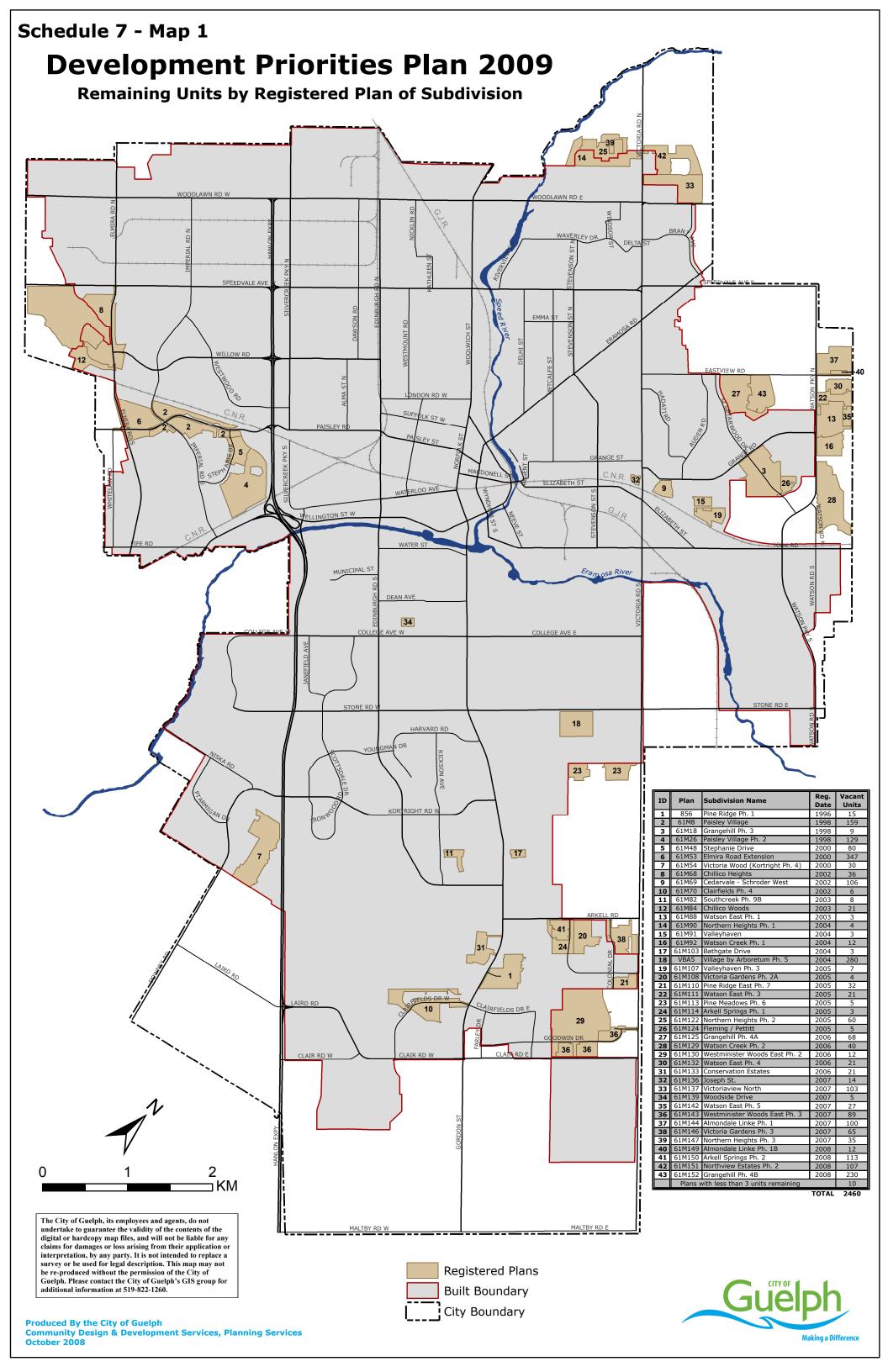
			Sin	gle-Detac	hed	Se	mi-Detach	ed	-	Townhous	е		Apartmen	t	То	otal
Registration Date			Total Units	Permits 2008	Vacant Units	Permits 2008	Vacant Units									
1996	856	Pine Ridge Ph 1	122		0				60		15				0	15
1998	61M8	Paisley Village	118		0	16		0	118		0	236		159	0	159
1998	61M18	Grangehill Ph 3	151	3	1	70		8	151		0	50		0	3	9
1998	61M26	Paisley Village Ph 2	222		0				129		129				0	129
2000	61M48	Stephanie Drive	41		0	60	2	0	21		0	80		80	2	80
2000	61M53	Elmira Road Extension			0							347		347	0	347
2000	61M54	Victoria Wood (Kortright 4)	88		0				30		30				0	30
2002	61M67	Southcreek Ph. 9A	64		2										0	2
2002	61M68	Chillico Heights	199	1	0	38	2	0	36		36				3	36
2002	61M69	Cedarvale- Schroder West			0				91		7	99		99	0	106
2002	61M70	Clairfields Ph 4	125		6										0	6
2003	61M82	Southcreek Ph 9B	50		8										0	8
2003	61M83	Westminister Woods Ph 4	177		0	44		2	38		0				0	2
2003	61M84	Chillico Woods	96	1	7	16		0	58		14				1	21
2004	61M90	Northern Heights Ph 1	145		4				12		0				0	4
2004	61M91	Valleyhaven	72		3										0	3
2004	61M103	Bathgate Drive	12	1	3										1	3
2004	4	Village by Arboretum Ph 5										405		280	0	280
2005	61M107	Valleyhaven Ph 3	66	4	7	22		0							4	7
2005	61M108	Victoria Gardens Ph 2A	106		4										0	4
2005	61M110	Pine Ridge East Ph 7	8		0	30		2	72	26	30				26	32
2005	61M114	Arkell Springs Ph 1	55	6	3	2		0							6	3
2005	61M119	Victoria Gardens Ph 2B	46		2				49						0	2
2005	61M124	Fleming/ Pettitt	55	4	5						0				4	5
2006	61M125	Grangehill Ph 4A	6	0	4										0	4
2006	61M133	Conservation Estates	80	12	7				28	14	14				26	21
2007	61M136	Joseph St.	15		14										0	14
2007	61M139	Woodside Drive	12	5	5										5	5
2008	61M148	973 Edinburgh Rd S	9	7	2										7	2
2008	61M150	Arkell Springs Ph 2	50	7	43				77	7	70				14	113
	*	Total	2190	51	130	298	4	12	970	47	345	1217	0	965	102	1452

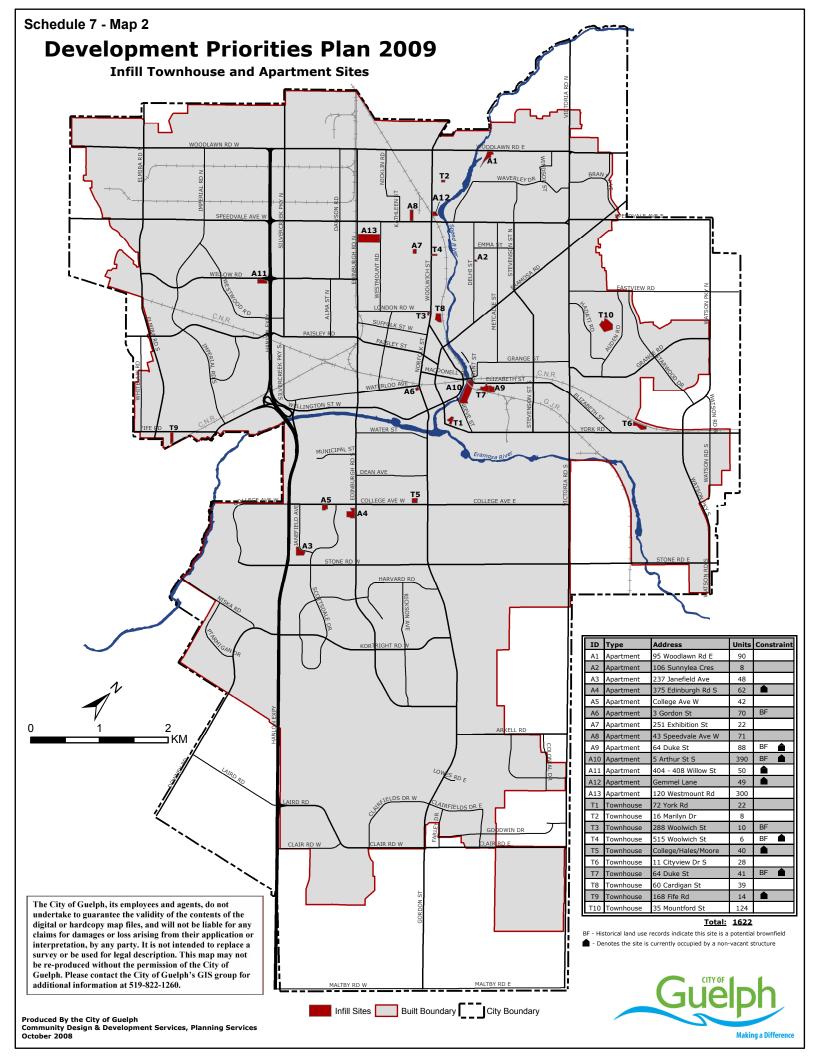
# Building Permits and Vacant Lots by Registered Plan of Subdivision in the Designated Greenfield Area

Registration	n		Sin	gle-Detacl	hed	Se	mi-Detach	ed	1	Townhous	е		Apartmen	t	To	tal
Date		Subdivision Name	Total Units	Permits 2008	Vacant Units	Permits 2008	Vacant Units									
2003	61M88	Watson East Ph 1	91	1	3										1	3
2004	61M92	Watson Creek Ph 1	30	0	0	32	0	0	8	0	0	12	0	12	0	12
2004	61M99	Watson East Ph 2	32	1	2	2	0	0							1	2
2005	61M111	Watson East Ph 3	67	0	9				79	0	12				0	21
2005	61M113	Pine Meadows Ph 6	42	4	5										4	5
2005	61M122	Northern Heights Ph 2	40	0	0	20	0	2	69	11	58				11	60
2006	61M125	Grangehill Ph 4A	140	21	62	22	0	0	65	14	0				35	62
2006	61M129	Watson Creek Ph 2	70	6	30	34	6	10							12	40
2006	61M130	vvestminister vvoods East Ph	188	22	12				6	0	0				22	12
2006	61M132	Watson East Ph 4	65	26	11				34	3	10				29	21
2007	61M137	Victoriaview North	160	42	48				55	0	55				42	103
2007	61M142	Watson East Ph 5	35	8	27										8	27
2007	61M143	vvestminister vvoods East Ph	159	95	64				40	15	25				110	89
2007	61M144	Almondale Linke Ph 1	93	15	78	32	16	16	33	27	6				58	100
2007	61M146	Victoria Gardens Ph 3	86	34	52	18	6	12	44	43	1				83	65
2007	61M147	Northern Heights Ph 3	43	8	35										8	35
2008	61M149	Almondale Linke Ph 1B	12	0	12										0	12
2008	61M151	Northview Estates Ph 2	54	0	54				53	0	53				0	107
2008	61M152	Grangehill Ph 4B	117		117	64	0	64	49	0	49				0	230
		Total Greenfield	1524	283	621	224	28	104	535	113	269	12	0	12	424	1006

**City-Wide Building Permit Summary** 

		•	.,	uu.			a. y							
	Single-Detached			Semi-Detached			Townhouse			Apartment			Total	
	Total	Permits	Vacant	Total	Permits	Vacant	Total	Permits	Vacant	Total	Permits	Vacant	Permits	Vacant
	Units	2008	Units	Units	2008	Units	Units	2008	Units	Units	2008	Units	2008	Units
Total Built-Up Area	2190	51	130	298	4	12	970	47	345	1217	0	965	102	1452
Total Greenfield	1524	283	621	224	28	104	535	113	269	12	0	12	424	1006
Total	3714	334	751	522	32	116	1505	160	614	1229	0	977	526	2458
-									% of Tota	l within l	Built Boun	dary	19.39%	59.07%
									% of Tota	l within	Greenfield		80.61%	40.93%





# Schedule 8 **2009 DPP Water/Wastewater Firm Capacity**

**Explanation**: This table shows the determination of how many units can be serviced (line 4) after subtracting the actual daily flow used (line 2 a) and 2 b)) and the servicing commitments (line 3) from the total available firm capacity (line 1). Line 5 shows how many units are proposed to be registered in the 2009 Development Priorities Plan and line 6 confirms whether there is capacity available for these units.

		Water	Wastewater
1	Firm Capacity	75,000 m <sup>3</sup> /day	64,000 m <sup>3</sup> /day
2 a)	Average Maximum Daily Flow (water)	64,361 m <sup>3</sup> /day	N.A.
2 b)	Average Daily Flow (wastewater)	N.A.	50,523 m <sup>3</sup> /day
3	Servicing Commitments	6,939 m³/day (5,260 units)	6,645 m <sup>3</sup> /day (5,260 units)
4	Available Servicing Capacity to Register New Dwelling Units (Uncommitted Reserve Capacity)	2805 units	6,601 units
5	Units to be Registered in 2009 based on the proposed Development Priorities Plan	1,160 units	1,160 units
6	Capacity Available	YES (1,645 units)	YES (5,441 units)

# **Notes**

1. Total Available Firm Capacity:

**Water -** the physical capacity of the constructed water infrastructure to deliver an annual daily flow of 75,000 m<sup>3</sup>/day of water supply.

**Wastewater** - the physical capacity of the constructed wastewater infrastructure to deliver an annual daily flow of 64,000 m<sup>3</sup>/day of wastewater treatment

- 2. a) **Maximum Daily Flow (water)** is the actual maximum daily flow based on the past three year average.
- 2. b) **Average Daily Flow (wastewater)** is the actual average daily flow for wastewater treatment based on the past three year average.
- Servicing Commitments are registered and zoned lots/blocks that could currently proceed to building permit and construction. The figure for servicing commitment for wastewater treatment also includes a total of 1260 m<sup>3</sup>/day committed to the Village of Rockwood.

# Schedule 8 2009 DPP Water/Wastewater Planning Capacity

**Explanation**: This table shows the determination of how many units can be serviced (line 5) after subtracting the actual daily flow used (line 2 a) and 2 b)), the servicing commitments (line 3) and the draft plan approval commitments (line 4) from the total available planning capacity (line 1). Line 6 how many units are proposed to be draft plan approved in the 2009 Development Priorities Plan and line 7 confirms whether there is capacity available for these units.

		Water	Wastewater
1	Planning Capacity	83,100 m <sup>3</sup> /day	73,300 m <sup>3</sup> /day
2 a)	Average Maximum Daily Flow (water)	64,361 m <sup>3</sup> /day	N.A.
2 b)	Average Daily Flow (wastewater)	N.A.	50,523 m³/day
3	Servicing Commitments	12,539 m³/day (9,505 units)	11,039 m <sup>3</sup> /day (9,505 units)
4	Draft Approval Commitments	1,364 m <sup>3</sup> /day (1034 units)	1070 m <sup>3</sup> /day (1034 units)
5	Available Servicing Capacity for New Draft Plan Approved Units (Uncommitted Reserve Capacity)	4,699 units	11,438 units
6	Units to be Draft Plan approved in 2008 based on the proposed Development Priorities Plan	1034 units	1034 units
7	Capacity Available	YES (3,665 units)	YES (10,016 units)

### Notes

### 1. Planning Capacity:

**Water -** includes the sum of the existing physical capacity of constructed water infrastructure plus additional water pumping certificates of approval, some of which are not currently available. Additional water supply capacity from the approved Arkell Springs Supply EA has been factored in the Planning Capacity shown on this chart.

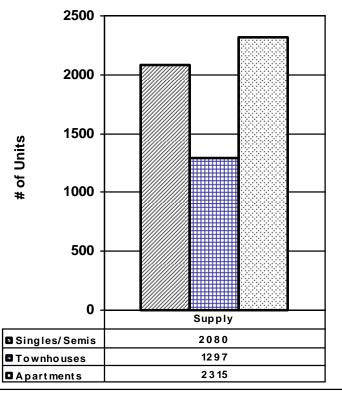
**Wastewater** - based upon the approved assimilative capacity of the Speed River. Plant expansion to provide an additional 9,000 m<sup>3</sup>/day of treatment capacity in order to reach the approved assimilative capacity is planned for 2011.

- 2. a) **Maximum Daily Flow (water)** is the actual maximum daily flow based on the past three year average.
- 2. b) Average Daily Flow (wastewater) is the actual average daily flow for wastewater treatment based on the past three year average.
- 3. **Servicing Commitments** are registered and zoned lots/blocks that could currently proceed to building permit and construction. The City provides servicing commitment at the time of lot/block registration in keeping with the agreement with the MOE. The figure for servicing commitment for wastewater treatment also includes a total of 1260 m<sup>3</sup>/day committed to the Village of Rockwood.

# Schedule 9 Total Draft and Registered Plan Analysis

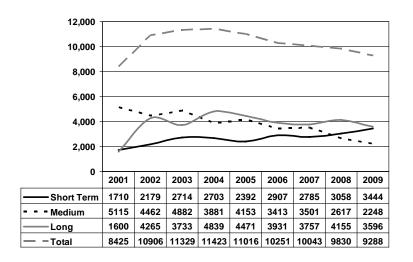
**Total Supply 2008** 





☑ Singles/Semis ■ Townhouses ☑ Apartments

# **DPP Overall Supply 2001-2009**



# **SCHEDULE 10**

# Responses to the Draft 2009 Development Priorities Plan

### Katie Nasswetter

From:

Astrid Clos [astrid.clos@ajcplanning.ca]

Sent:

October 24, 2008 11:11 AM

To:

Katie Nasswetter

Cc:

'Tom Krizsan'

Subject:

RE: 2009 Draft DPP Schedules for Review

Follow Up Flag: Follow up

Flag Status:

Completed

Hi Katie,

The Krizsan-Bird property should be shown as "Thomasfield Homes Limited". The registration date should be shown as 2009. Thank you.

Regards,

Astrid

Astrid J. Clos Planning Consultants 423 Woolwich Street Suite 201 Guelph, Ontario N1H 3X3

Phone (519) 836-7526 (836-PLAN) Mobile Number (519)710-7526 (519)710-PLAN Fax (519) 836-9568

Email astrid.clos@ajcplanning.ca

### Katie Nasswetter

From: peter linke [almondale@rogers.com]

Sent: November 3, 2008 1:42 PM

To: Katie Nasswetter

Subject: Draft DPP: 23T-04501 Page 3 in Schedule 4

Hello Katie.

For the residential component of the above, we are aiming at Registration and Servicing in 2009.

Re Commercial: This piece actually belongs to Phase 1 and was registered Nov. 28, 2007. According to MPAC it is known as 320 Eastview Road.

Please correct the measurement: It has 1.406 ha, 3.474 acres or 14,058.5 sq.m.

Thanks.

Best Regards.

Peter Linke

#### Katie Nasswetter

From:

Charles Cecile [esnell@sentex.net]

Sent:

November 12, 2008 10:28 AM

To:

Katie Nasswetter

Cc:

fieldwebster@sympatico.ca

Subject:

Development Priorities Plan 2009

Follow Up Flag: Follow up

Flag Status:

Red

Katie Nasswetter Community Design and Development Services City of Guelph

Re: Comments on the Development Priorities Plan 2009

The Guelph Field Naturalists, Environment Committee, has reviewed the draft schedules and mapping of the above and offer the following comments:

We wish to re-emphasize our belief that the Dallan Phase 1 (23T-06503) proposed development should not proceed at this time and should not be considered in this Development Priorities Plan 2009 or future DPPs until such time that

- a regional secondary plan is in place or other larger scale plan for the Moraine lands in the City; otherwise, we feel it represents another piece-meal development on the Moraine
- the Hall's Pond Provincially Significant Wetland (PSW) Complex is considered in its entirety in a larger, regional context by this development proposal which we feel is required to ensure the sustainability of this sensitive wetland/recharge area and to prevent long term ecological impacts that piece-meal development might inflict
- · the issue of the Greenbelt extension is settled and decided
- the City's Natural Heritage Strategy is completed

Thank you for the opportunity to comment. Charles Cecile

Environment Committee Guelph Field Naturalists

cc. Valerie Fieldwebster, President, Guelph Field Naturalists



A Heritage of Quality, Built One Home at a Time Since 1978

### November 14, 2008

City of Guelph Planning and Building Services 2 Wyndham Street, 3<sup>rd</sup> Floor Guelph, Ontario N1H 3A1

Attention:

Ms. Katie Nasswetter

Senior Development Planner

Dear Katie,

Re:

City of Guelph Development Priorities Plan 2009 Response to Draft Schedules and Mapping

Thank you for the opportunity to provide input into the preparation of your annual Development Priorities Plan. We have reviewed the schedules and would like to comment on Westminster Woods East Phase 4 (#23T02502). As you are aware, we have been meeting with City Staff recently to finalize requirements for resubmission of this Draft Plan. A formal resubmission will be made within the next few days.

I have attached a copy of the Draft Plan for your reference. This Plan covers the balance of Westminster Woods East and includes:

- Block 89 Catholic Elementary School Site
- 85 Singles
- Block 86 Medium/High Density
- Block 87 Medium/High Density
- Block 88 Mixed Use
- Block 90 & 91- Open Space

The draft plan density range proposed is from 55 to 65 people&jobs/ha. I have also attached a corresponding master site plan. The proposed density and unit breakdown is as follows:

- Singles 85
- Townhouses 329
- Apartments 192
- Total Units = 606
- Density (p+j/ha) = 58.03

Based on our discussions with City Staff and the Catholic School Board's construction schedule for the opening date of September 2010, our expectation is that the Phase 4 plan would be draft approved in March/April 2009 and Registered shortly thereafter.

www.reidsheritagegroup.com

6783 Wellington Rd. 34, R.R. #22, Cambridge, Ontario N3C 2V4

Telephone: (519) 658-6656 Fax: (519) 654-9746 Further to recent discussions with City Staff, we have a prepared a proposed First Phase Plan (see attached). This plan enables the delivery of the school site and falls within the City's 200 unit target.

Thank you for the opportunity to provide to you our expectations with respect to this key development approval. All of these targets need to be realized in order to bring this important and successful project to completion.

Please feel free to call me should you wish to discuss this outline further.

Sincerely,

Reid's Heritage Group

Jeff Robinson

Land Development Project Manager

Encl.

cc: Tim Blevins, Reid's Heritage Group

John Wood, Westminster Woods

Alfred Artinger, Reid's Heritage Group Brian Blackmere, Reid's Heritage Group

Don Drone, Wellington Catholic District School Board

# **BLACK, SHOEMAKER, ROBINSON & DONALDSON**



351 Speedvale Avenue West Guelph, Ontario N1H 1C6

TEL: (519) 822-4031 FAX: (519) 822-1220

November 14, 2008

Ms. Katie Nasswetter Senior Development Planner Community Design and Development Services Planning Division City of Guelph 59 Carden Street GUELPH, Ontario

Community Design and Development Services

Project: 01-3367

NOV 1 9 ZOOR

Dear Ms. Nasswetter:

Re:

N1H 3A1

**Development Priorities Plan 2009** Victoria Park West Golf Course

Draft Plan of Subdivision/Common Element Condominium

1159 Victoria Road South

**Owner: Diodoro Investments Limited** 

I am responding to the draft 2009 Development Priorities Plan.

The owners of the Victoria Park West Golf Course redevelopment are extremely disappointed in the significant change in the proposed Development Priority Plan that revises the date for consideration of their project from 2008 to post 2010.

The City has provided no indication for this dramatic change. You may be aware that the owner has been working very closely with City staff to address issues raised at Council regarding the development concept for this property. We have recently arrived at a plan that appears to address the major issues regarding this site and are finalizing additional technical reports to assist the Grand River Conservation Authority in their evaluation of these changes.

We request that staff revise the proposed timing for consideration of the draft plan and move the date to 2009.

Should you have any questions, please call me.

Yours very truly,

**BLACK, SHOEMAKER, ROBINSON & DONALDSON LIMITED** 

Nancy Shoemaker, MCIP, RPP

aney Shoema

Copy: Mr. Ted De Corso, Victoria Park West Golf Course

# **SCHEDULE 11**

# **Staff Response to Draft 2009 DPP Comments**

### 1897 Gordon Street – Thomasfield Homes (ZC0306)

Astrid Clos on behalf of the applicant requested the property name be corrected and that registration of the property should occur in 2009.

Staff have updated the property name but have decided against moving registration of this property forward to 2009. Review of this application has begun but public review and timing for servicing is still needed. This plan is also in the Greenfield area of the City and a more conservative approach to Greenfield development is needed in order to ensure that City intensification targets are met.

# Morning Crest Subdivision/Almondale Homes (23T04501)

Peter Linke on behalf of the Morning Crest subdivision (340 Eastview Road) indicated an error in Schedule 4 regarding the commercial component and overall area. Staff acknowledge this error and have updated Schedule 4 with the correct area that remains to be developed.

### Dallan Subdivision (23T08503)

Charles Cecile on behalf of the Guelph Field Naturalists requested that Dallan Subdivision not proceed or be considered in the DPP until environmental issues included full review of the wetlands, moraine, Greenbelt, and Natural Heritage Strategy are complete.

A phase of this subdivision is currently included in the 2009 DPP for draft approval, with registration placed in the post-2010 timeframe. The issues brought forward by Mr. Cecile will be dealt with in the staff review of issues prior to the proposal being brought back to Council for a recommendation.

### Westminister Woods (23T02502)

Jeff Robinson on behalf of Reid's Heritage Group requested that draft approval and registration be included in 2009 for Phase 4 of Westminister Woods Subdivision.

Staff have reviewed this request and worked with the applicant to include a portion of this phase of the development for draft plan approval and registration in 2009. The entire

portion considered to be Phase 4 is too large (approximately 500-600 units) to be approved at one time.

# Victoria Park Village (23CDM05506)

Nancy Shoemaker on behalf of the applicant requested that this subdivision be considered for draft plan approval in 2009.

Staff have reviewed this request but not included this plan in those anticipated for draft approval in 2009. Given that significant changes to the design are anticipated, the plan will need to go through the public process in 2009, once it is resubmitted. There are still significant concerns about secondary access and environmental considerations on this site as well as a need for a phasing plan.